

Notes

The TAN15 Defended Zones have been created for the areas behind flood defences managed and maintained by Risk Management Authorities that have a minimum, Present Day Standard of Protection of 1% (1 in 100) annual event probability (AEP) for rivers plus climate change and freeboard. The map shows the flood risk data and information based on the map title and legend. If no data is displayed on the map, or not all features are present, this indicates that the respective flood source or features are not present within this area.

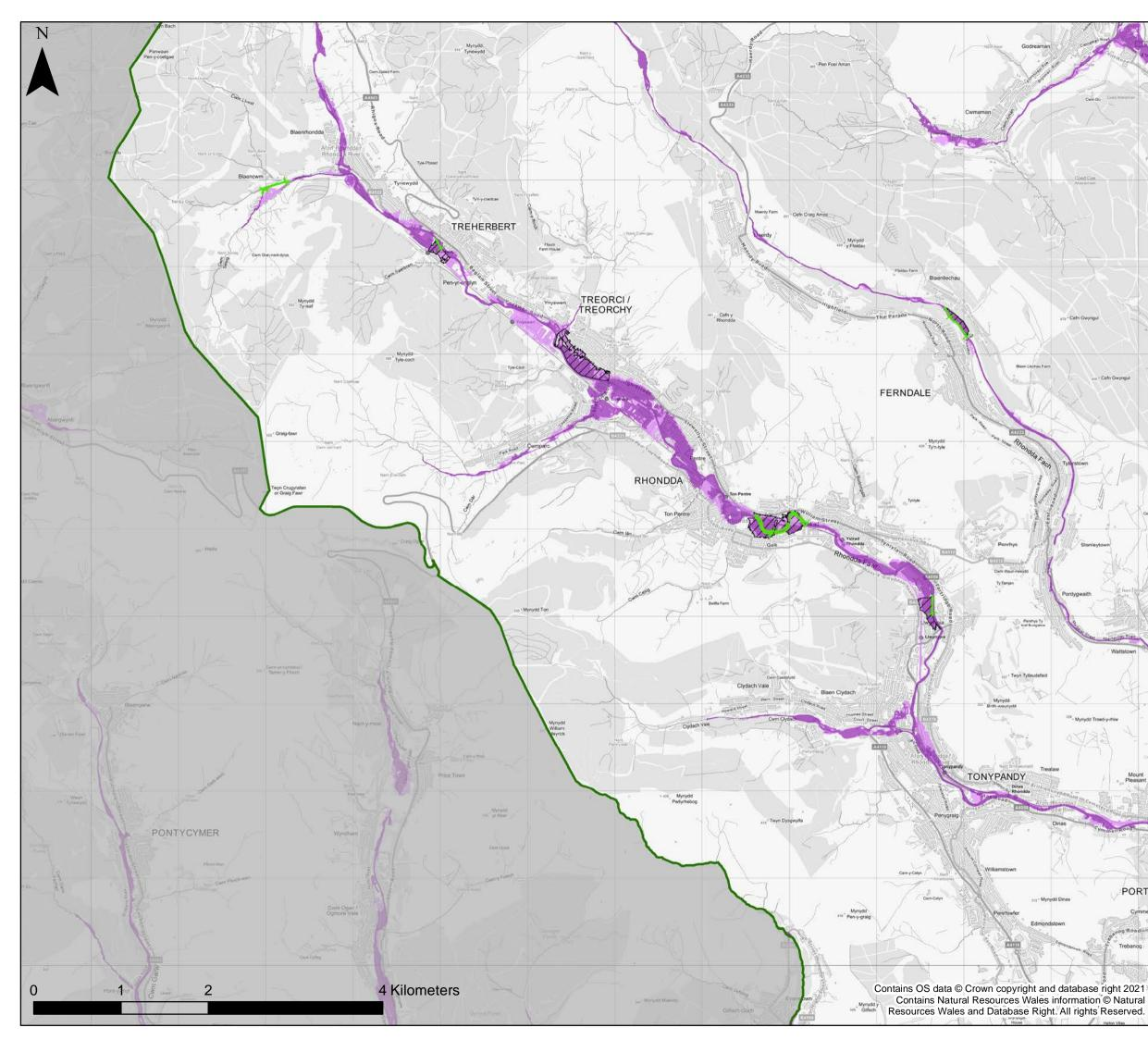
JBA

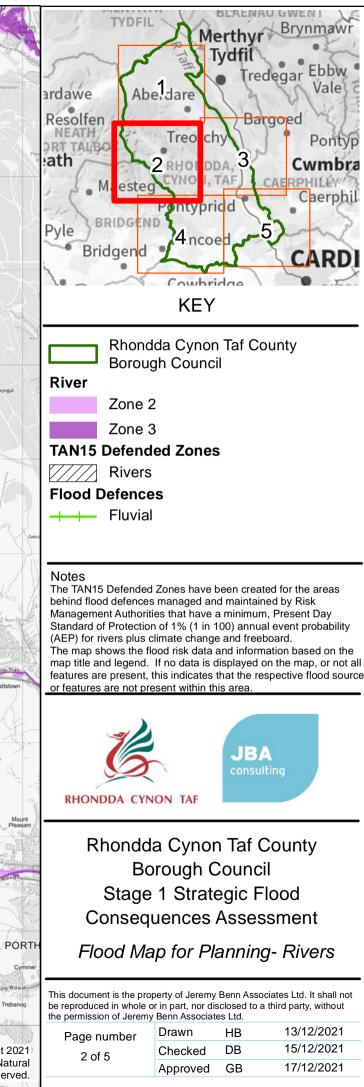


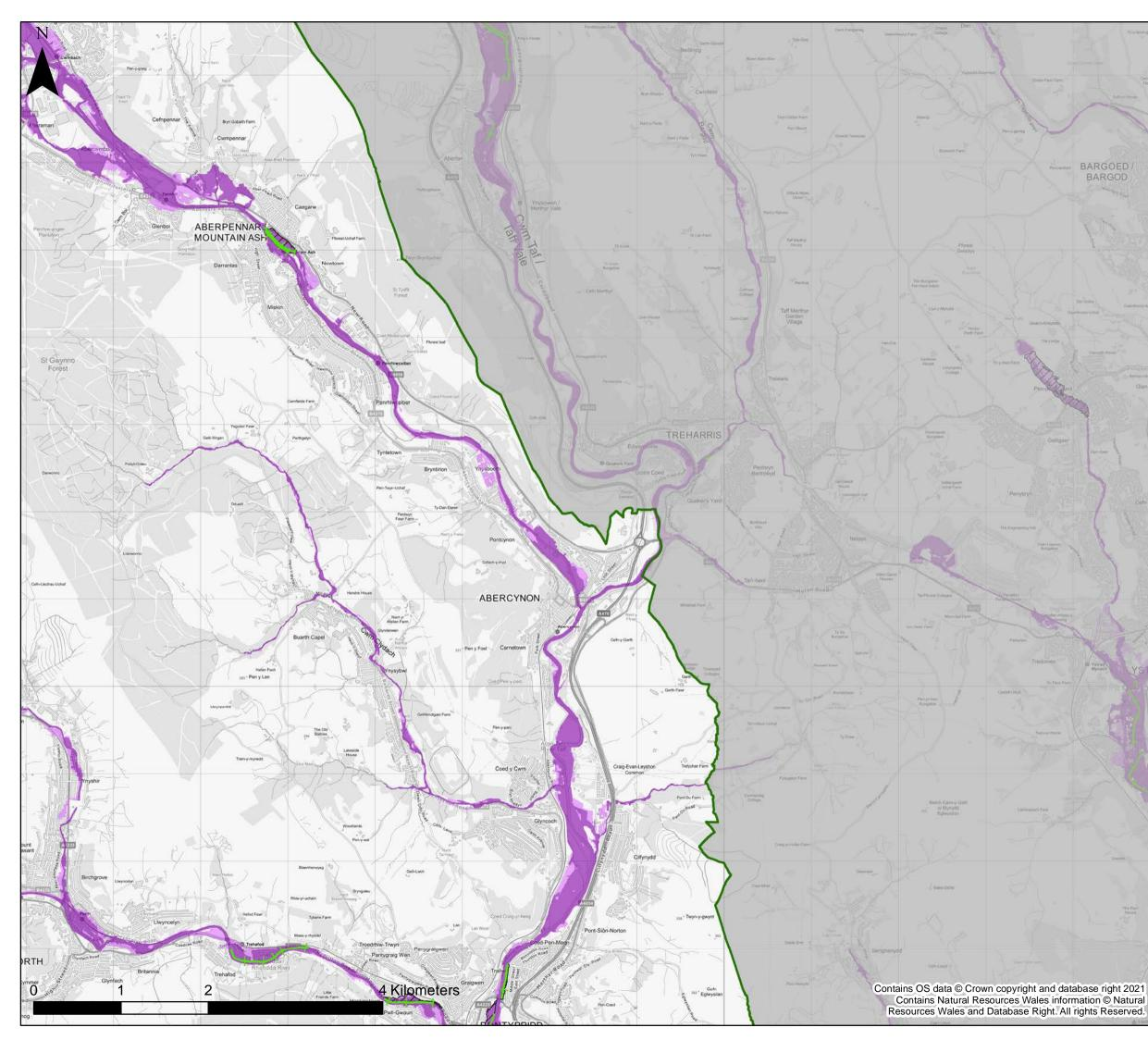
Rhondda Cynon Taf County Borough Council Stage 1 Strategic Flood Consequences Assessment

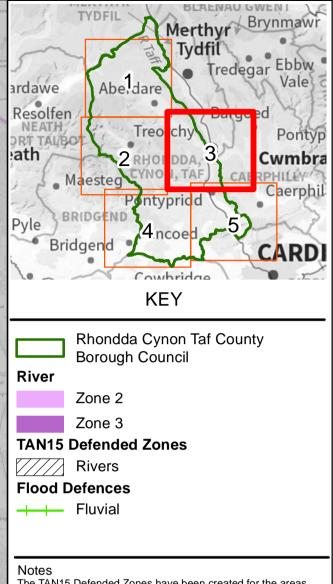
Flood Map for Planning- Rivers

Page number 1 of 5	Drawn	HB	13/12/2021
	Checked	DB	15/12/2021
	Approved	GB	17/12/2021









The TAN15 Defended Zones have been created for the areas behind flood defences managed and maintained by Risk Management Authorities that have a minimum, Present Day Standard of Protection of 1% (1 in 100) annual event probability (AEP) for rivers plus climate change and freeboard. The map shows the flood risk data and information based on the map title and legend. If no data is displayed on the map, or not all features are present, this indicates that the respective flood source or features are not present within this area.

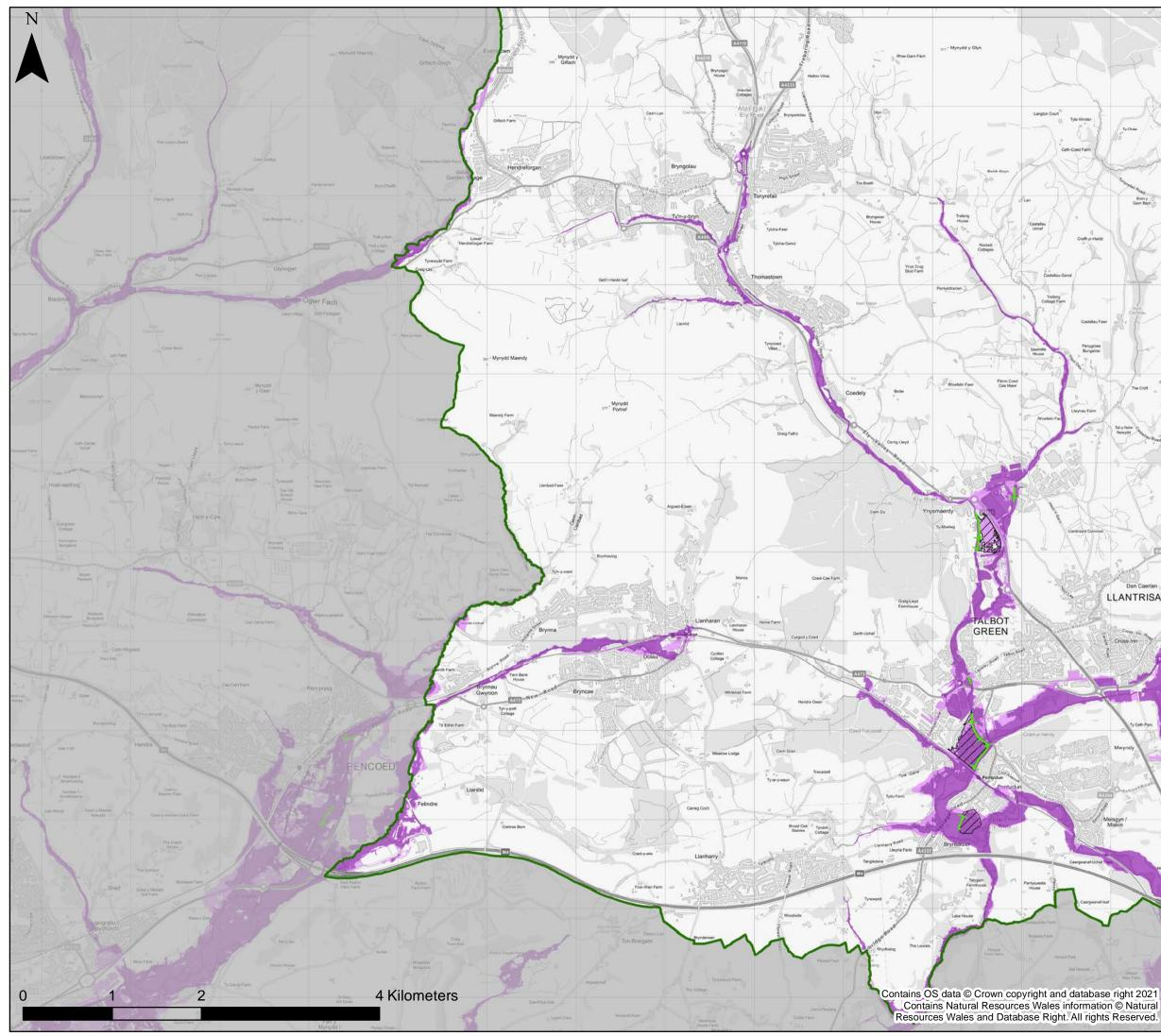
JBA

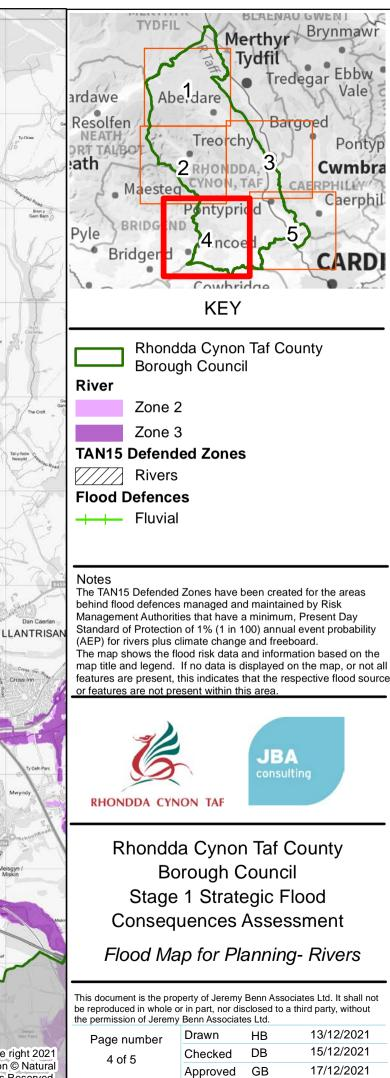


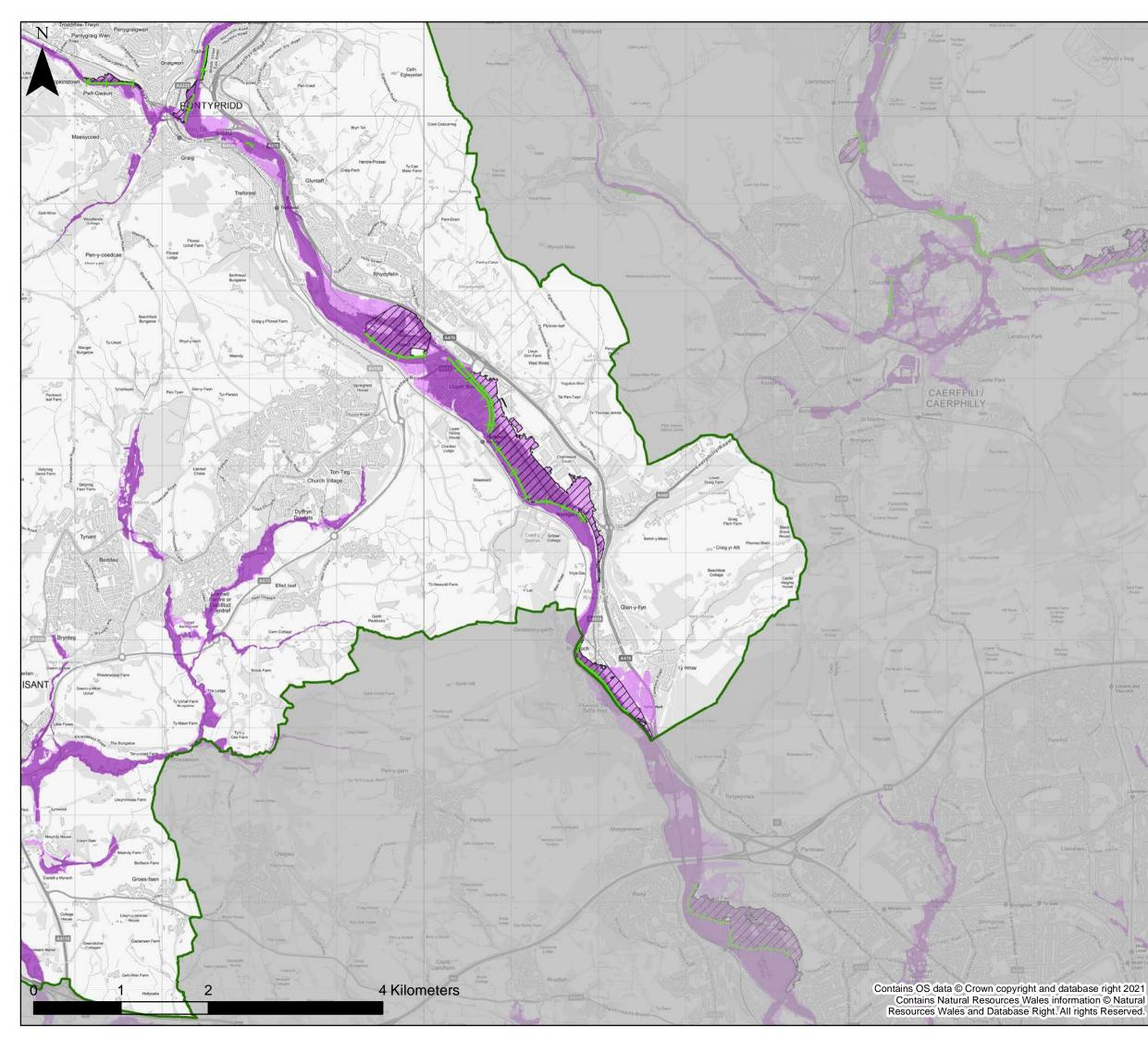
Rhondda Cynon Taf County Borough Council Stage 1 Strategic Flood Consequences Assessment

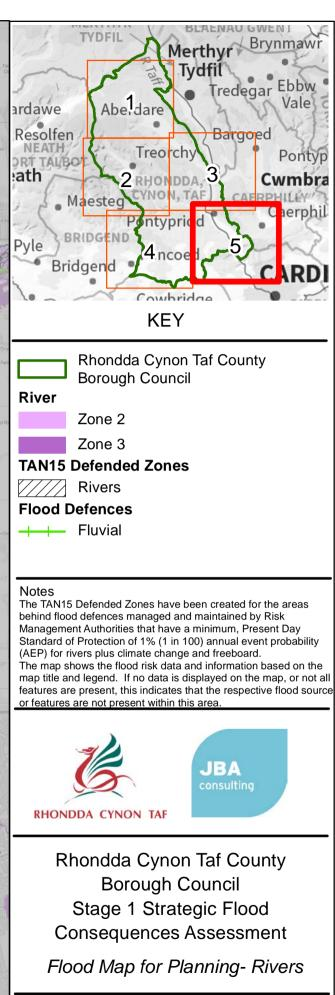
Flood Map for Planning- Rivers

the permission of defemily Bernin accounted Eta.			
Page number 3 of 5	Drawn	HB	13/12/2021
	Checked	DB	15/12/2021
	Approved	GB	17/12/2021

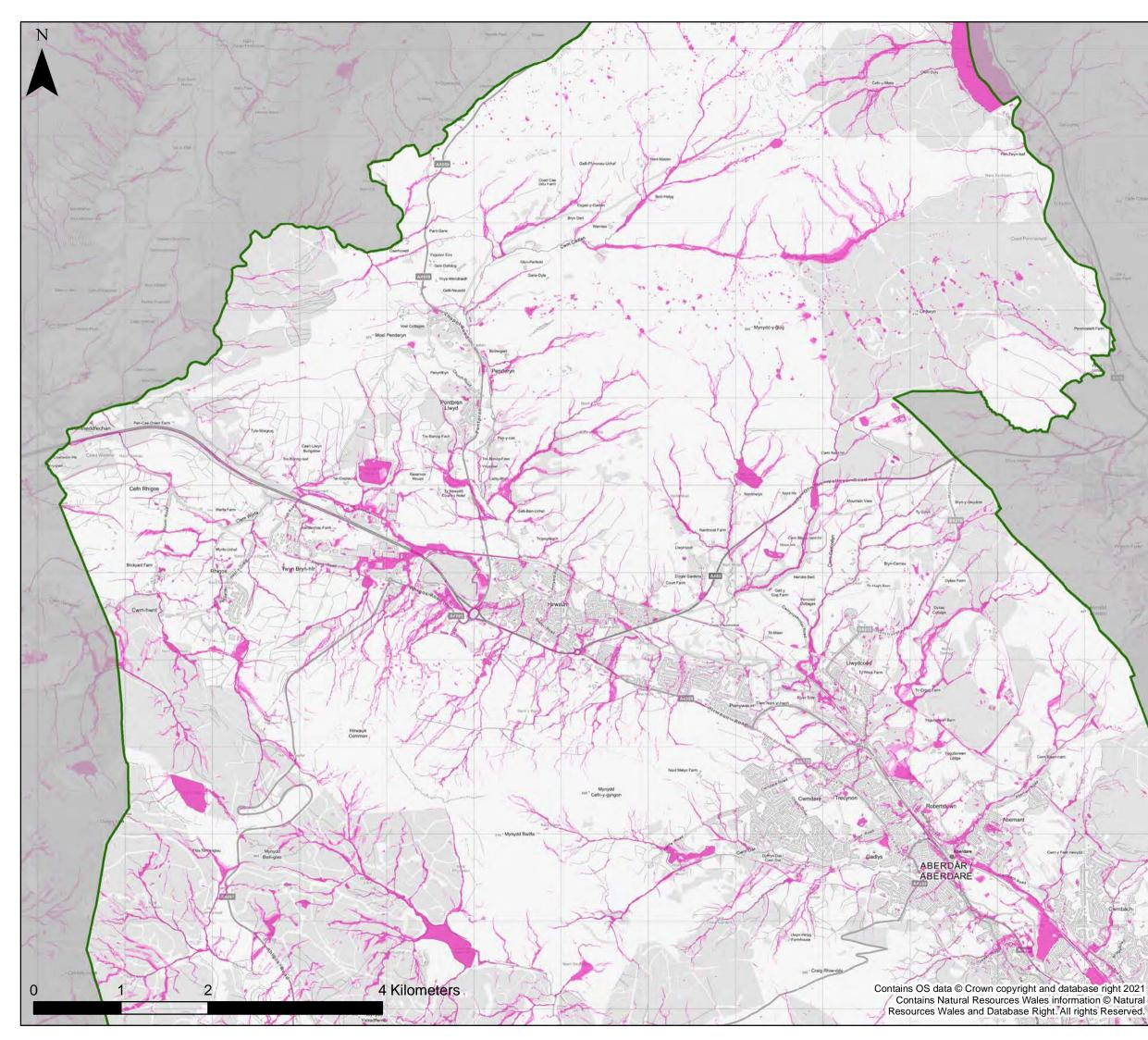


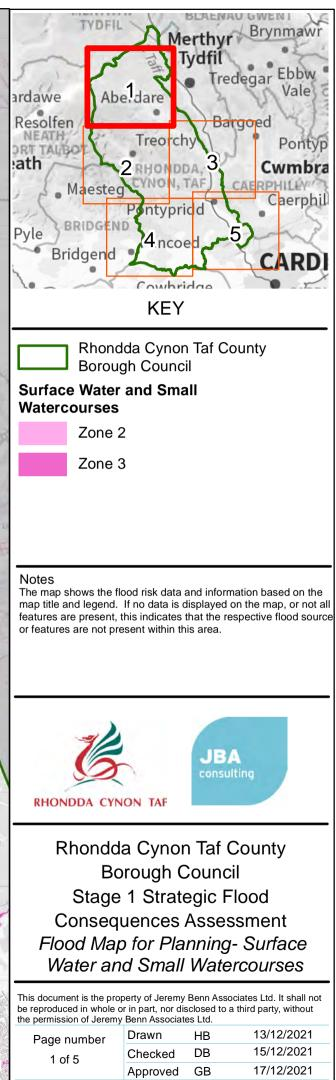


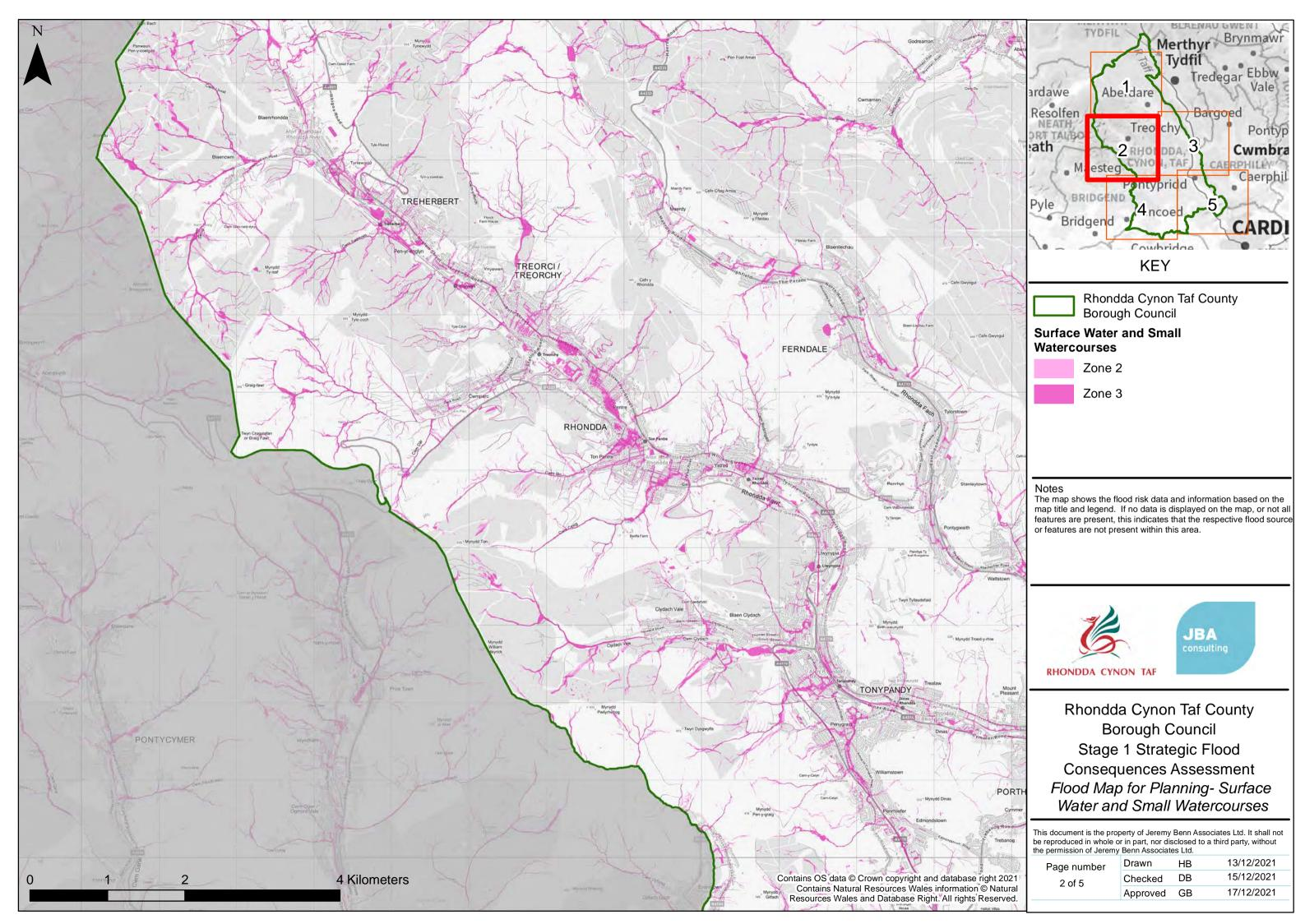


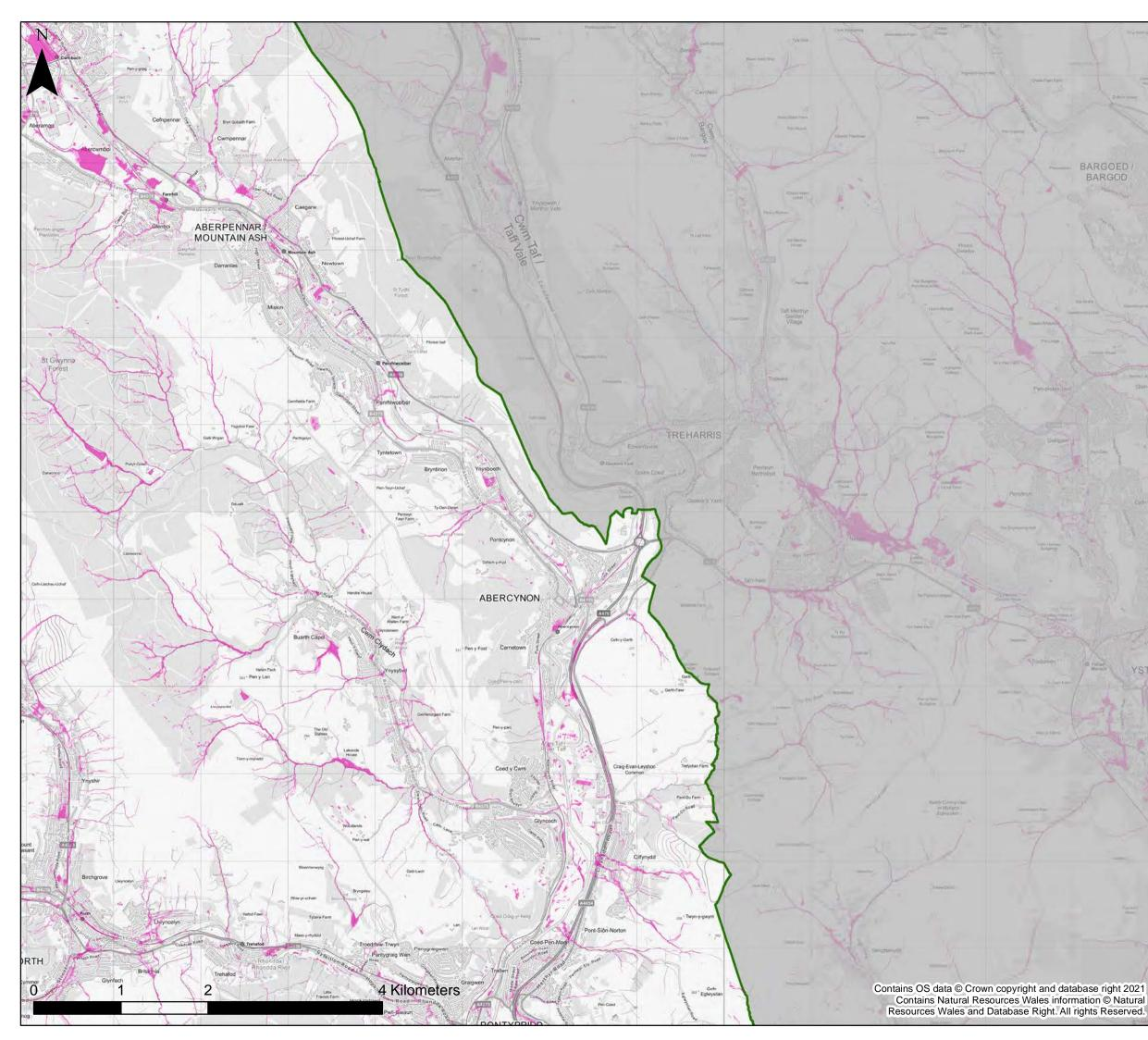


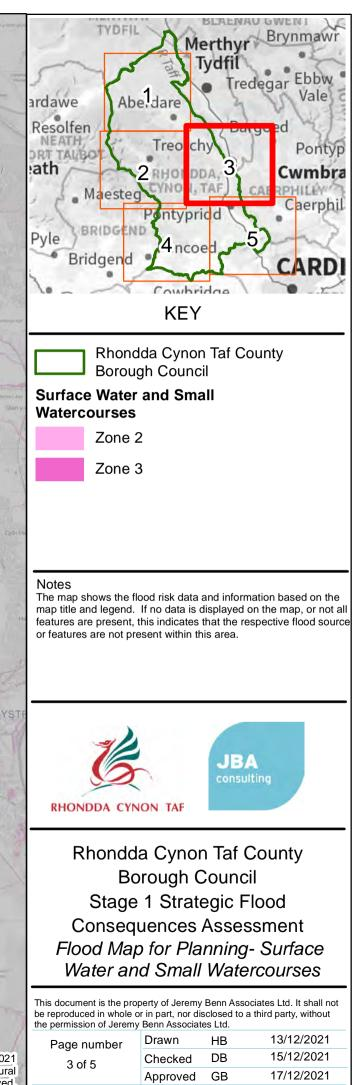
Page number	Drawn	HB	13/12/2021
5 of 5	Checked	DB	15/12/2021
3013	Approved	GB	17/12/2021

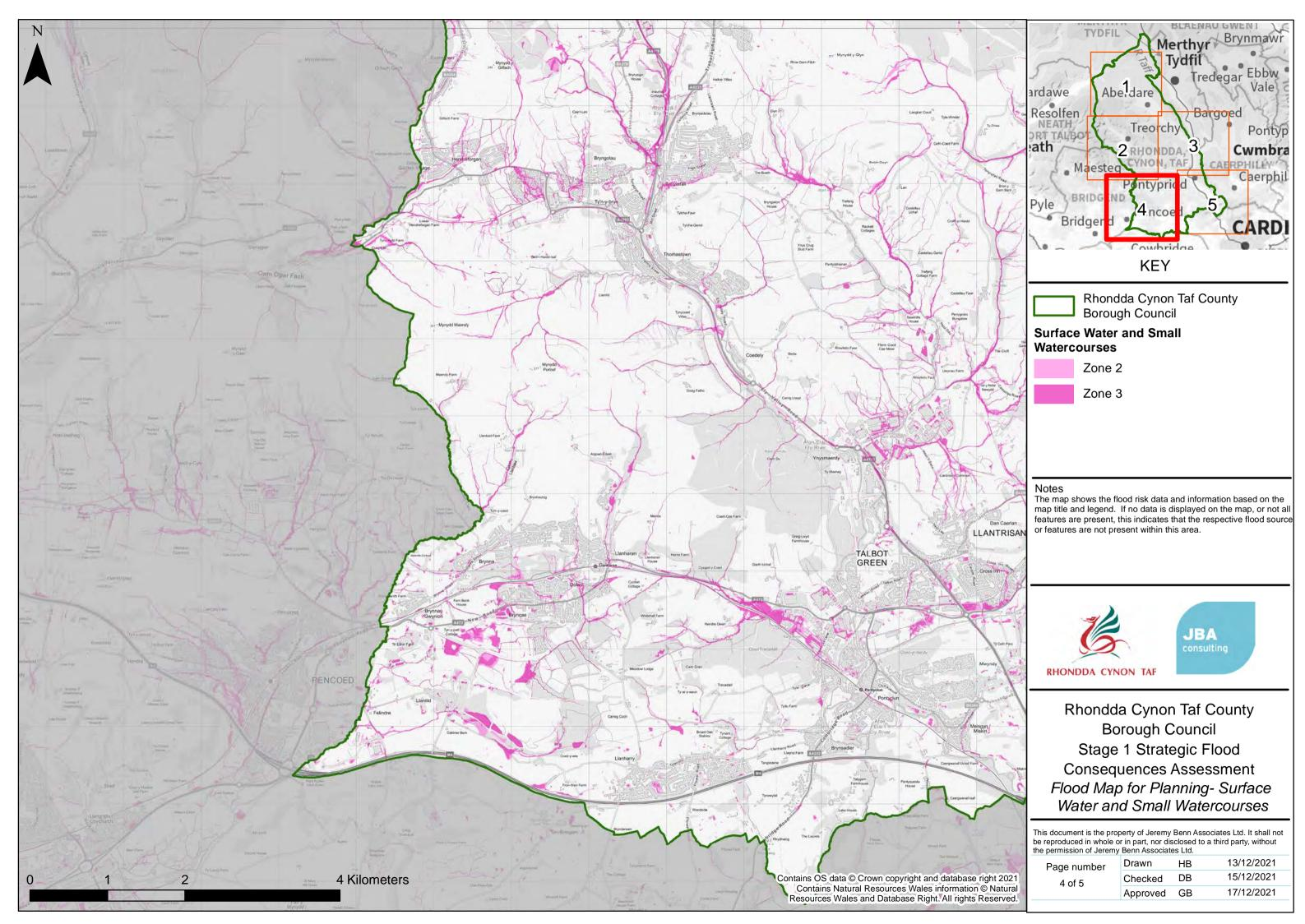


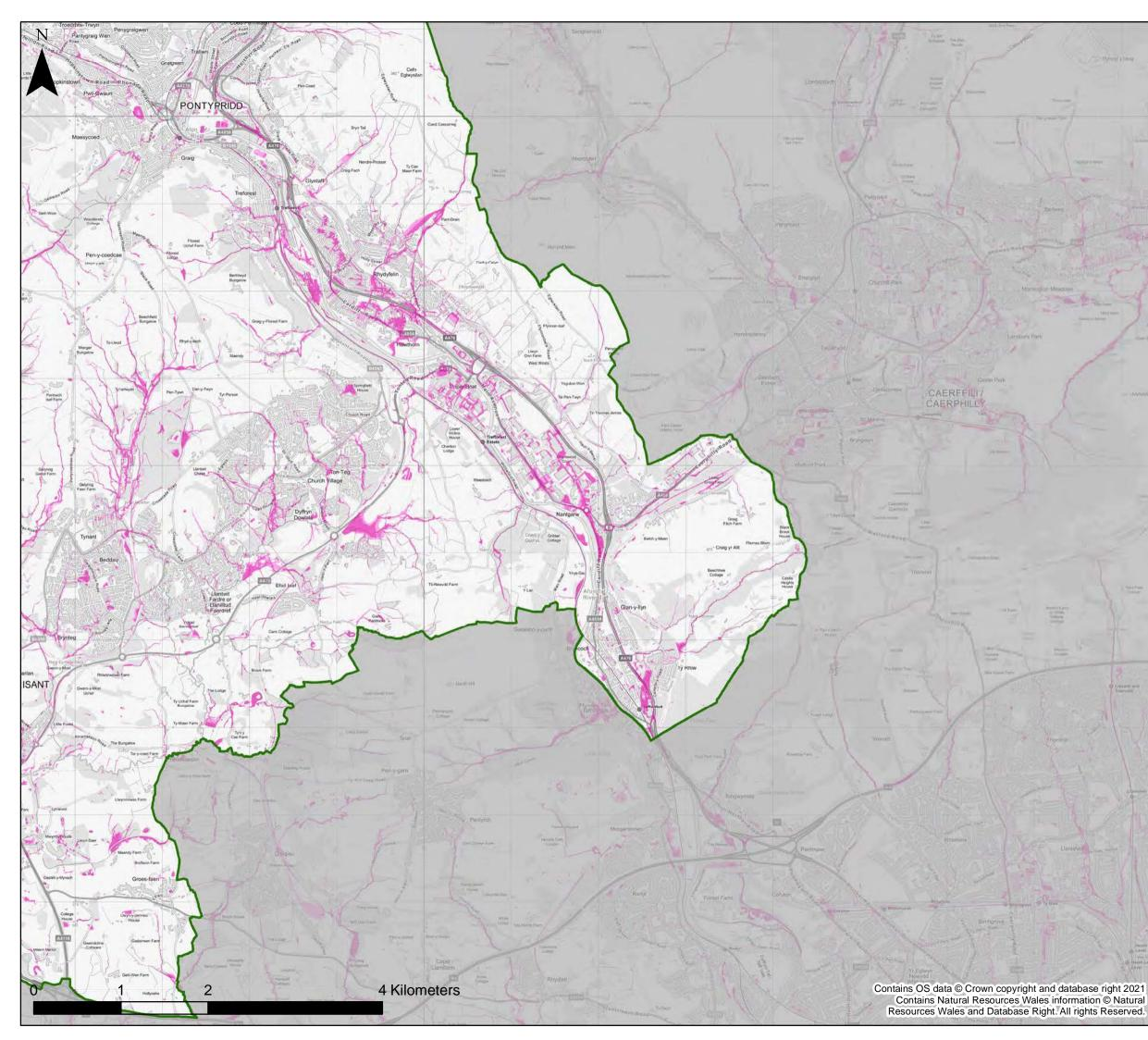


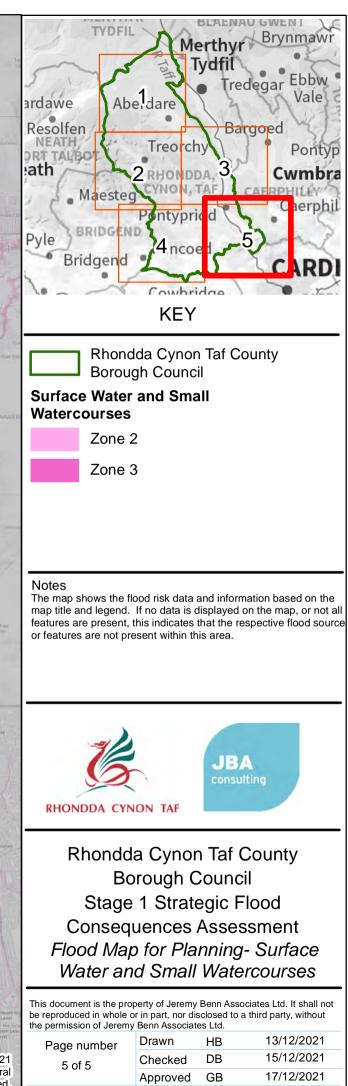


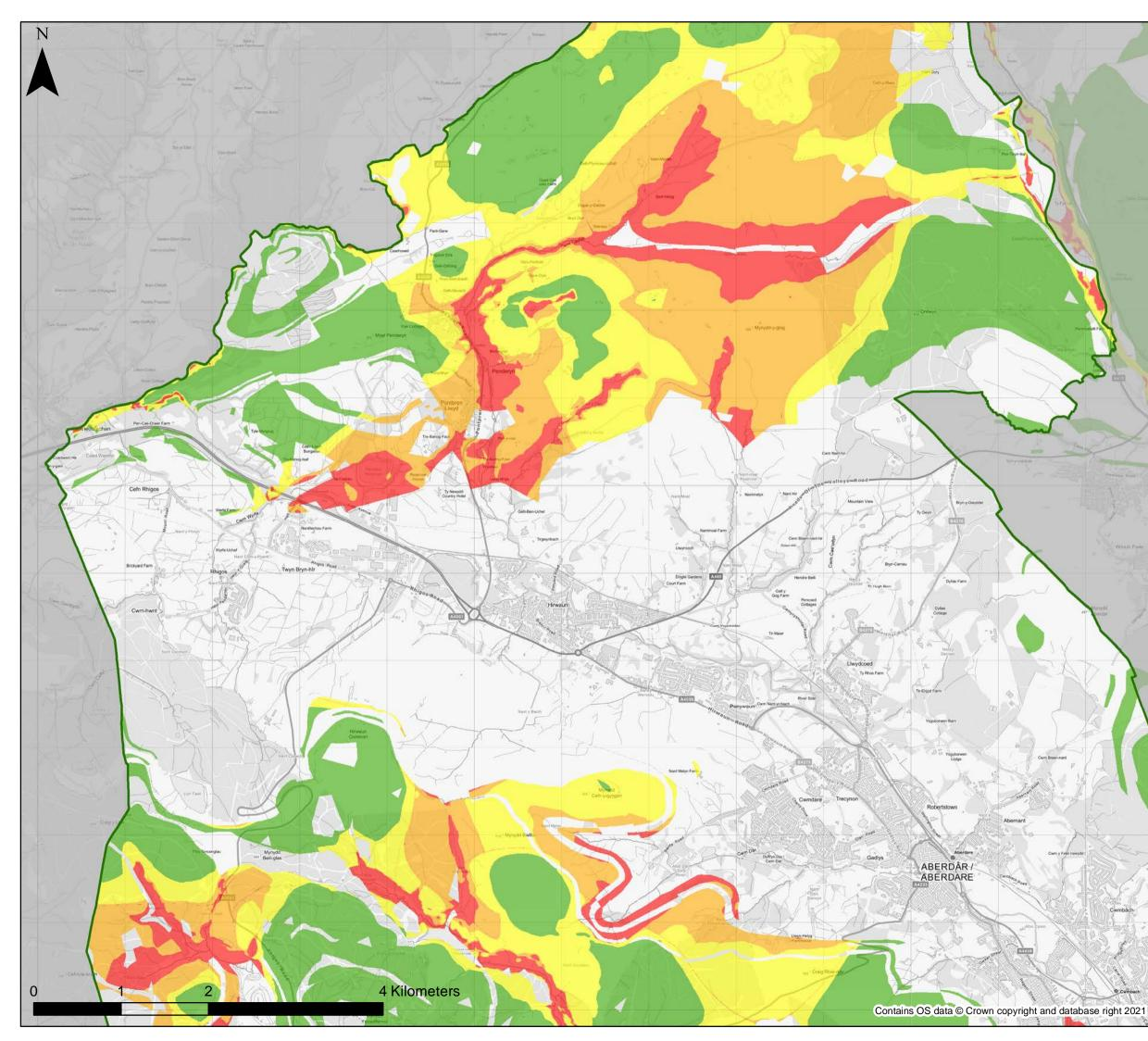


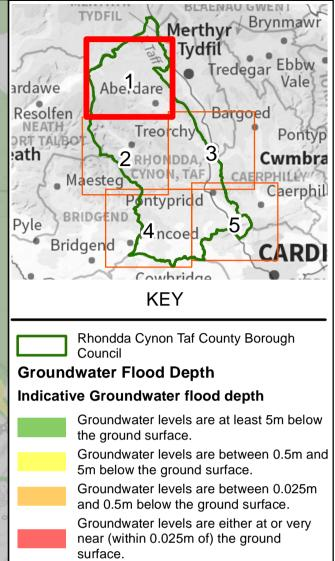














Low risk.

Notes

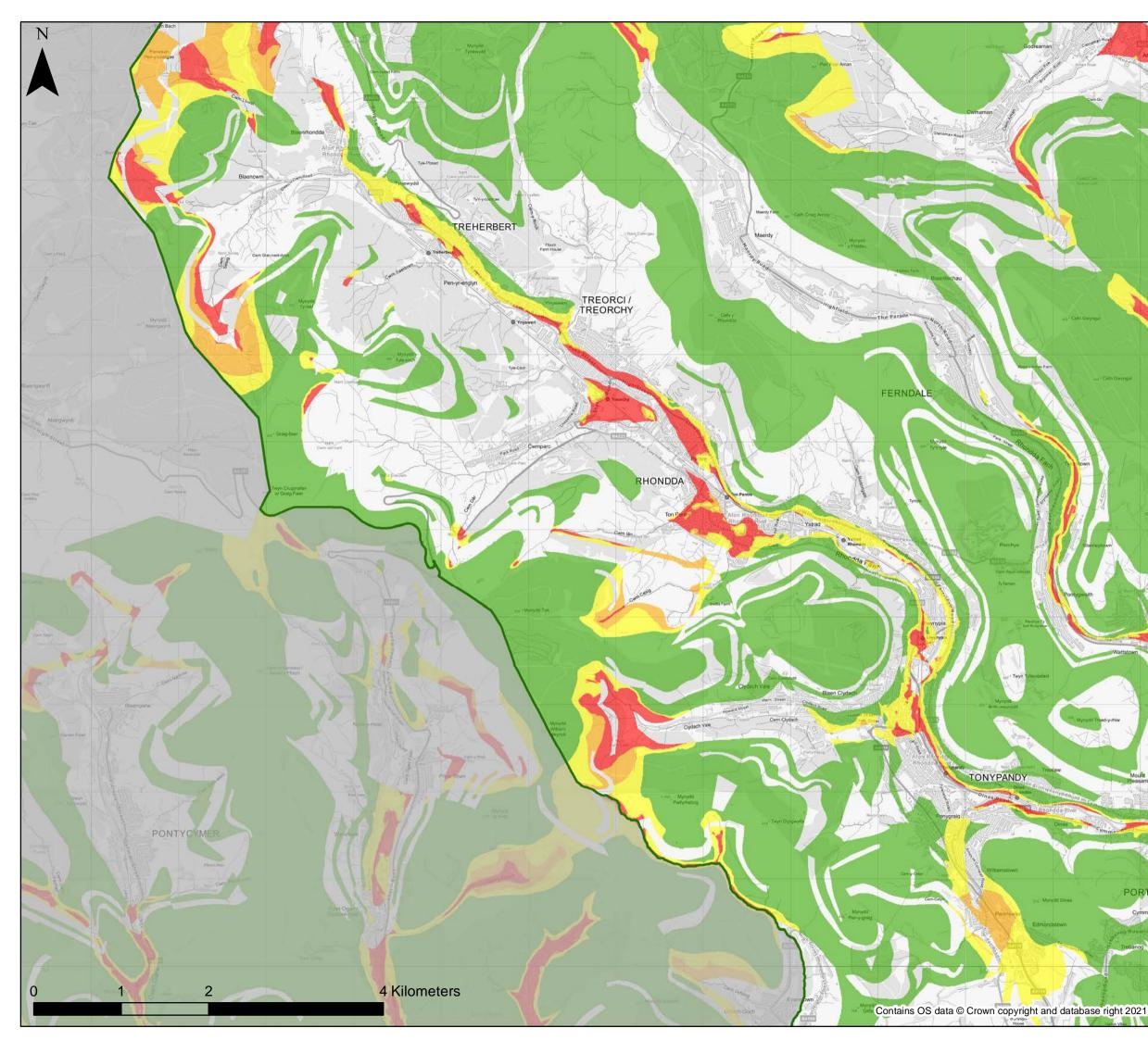
The map provides an indicative assessment of groundwater flood hazard on a 5m grid. Please refer to Section 4 of the SFCA Report for further detail of the dataset used to define the potential for groundwater emergence. The map shows the flood risk data and information based on the map title and legend. If no data is displayed on the map, or not all features are present, this indicates that the respective flood source or features are not present within this area.

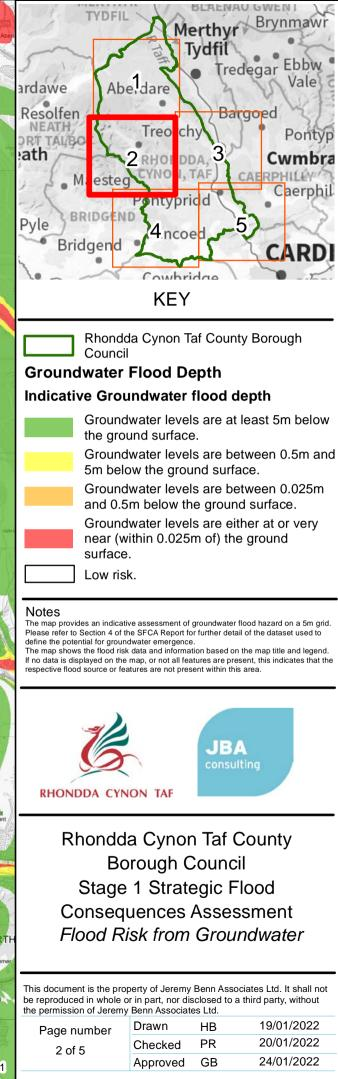
JBA

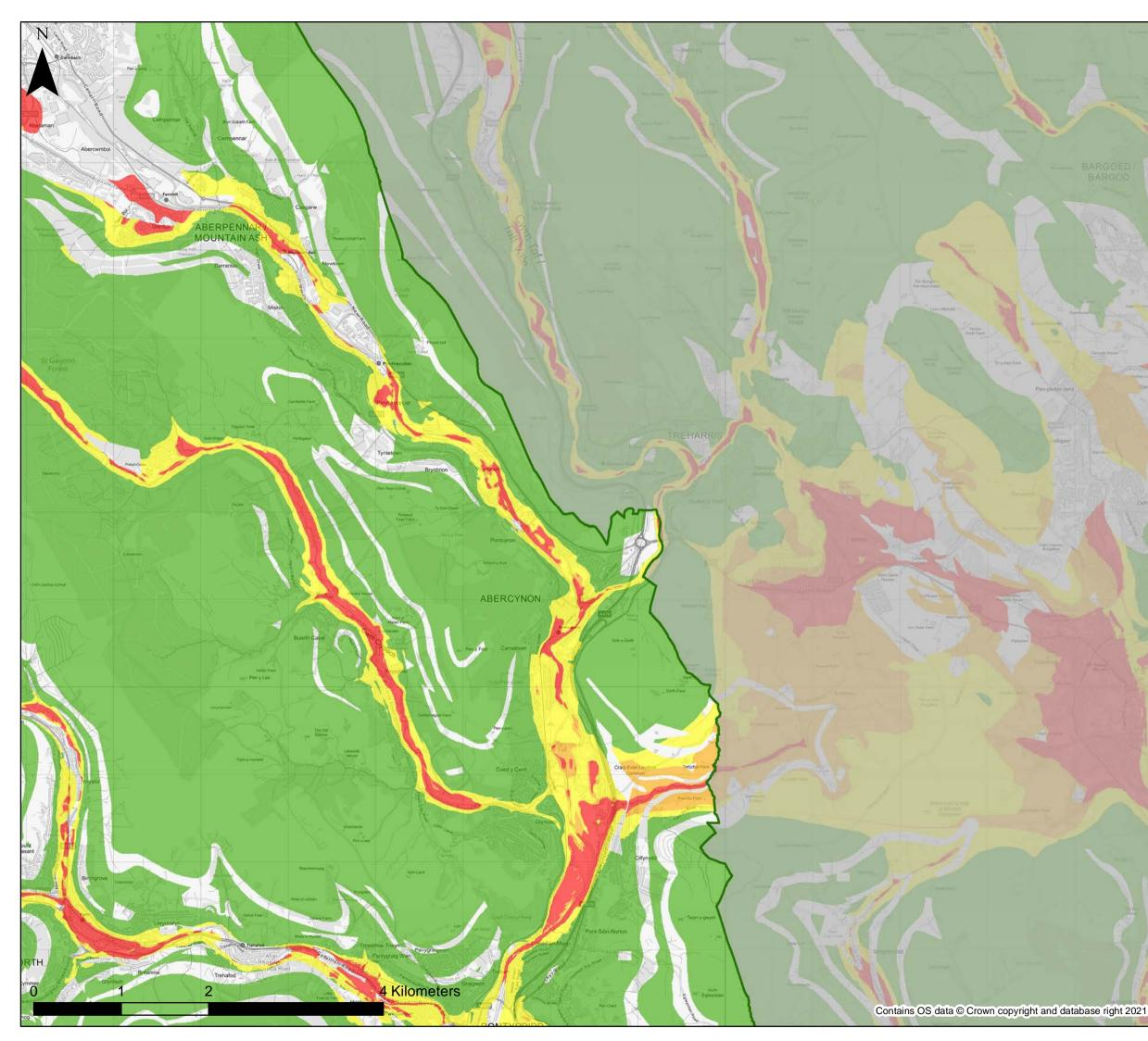


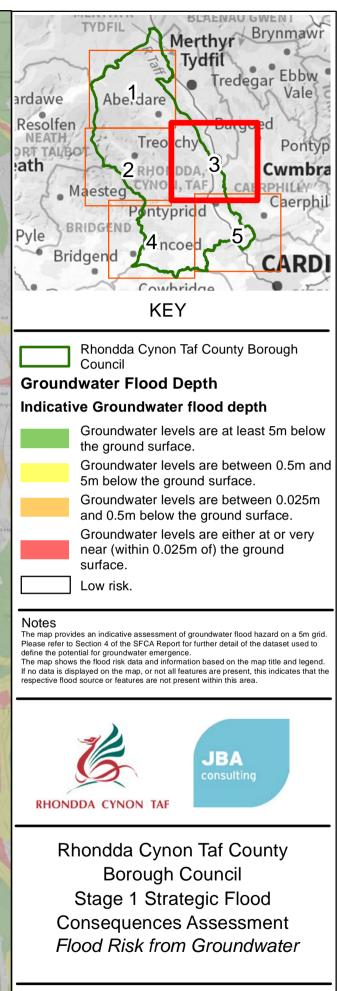
Rhondda Cynon Taf County Borough Council Stage 1 Strategic Flood Consequences Assessment Flood Risk from Groundwater

Page number 1 of 5	Drawn	HB	19/01/2022
	Checked	PR	20/01/2022
	Approved	GB	24/01/2022

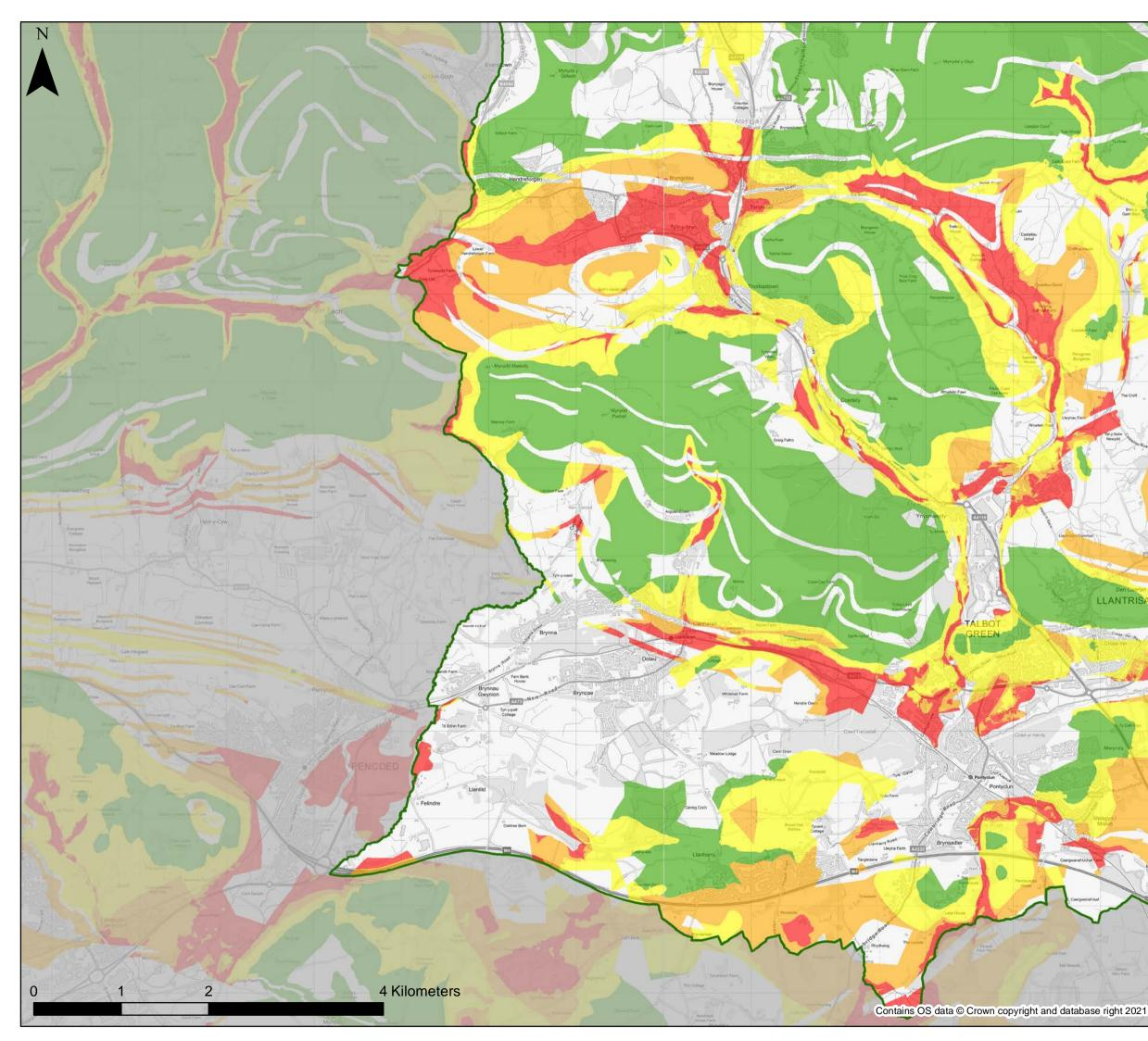


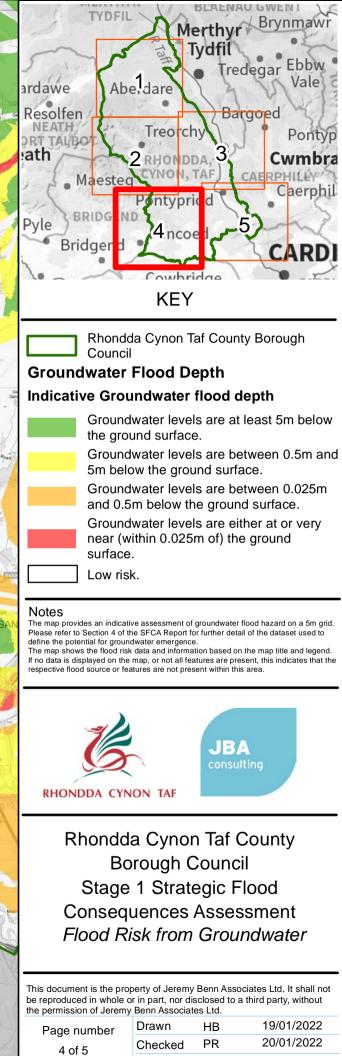






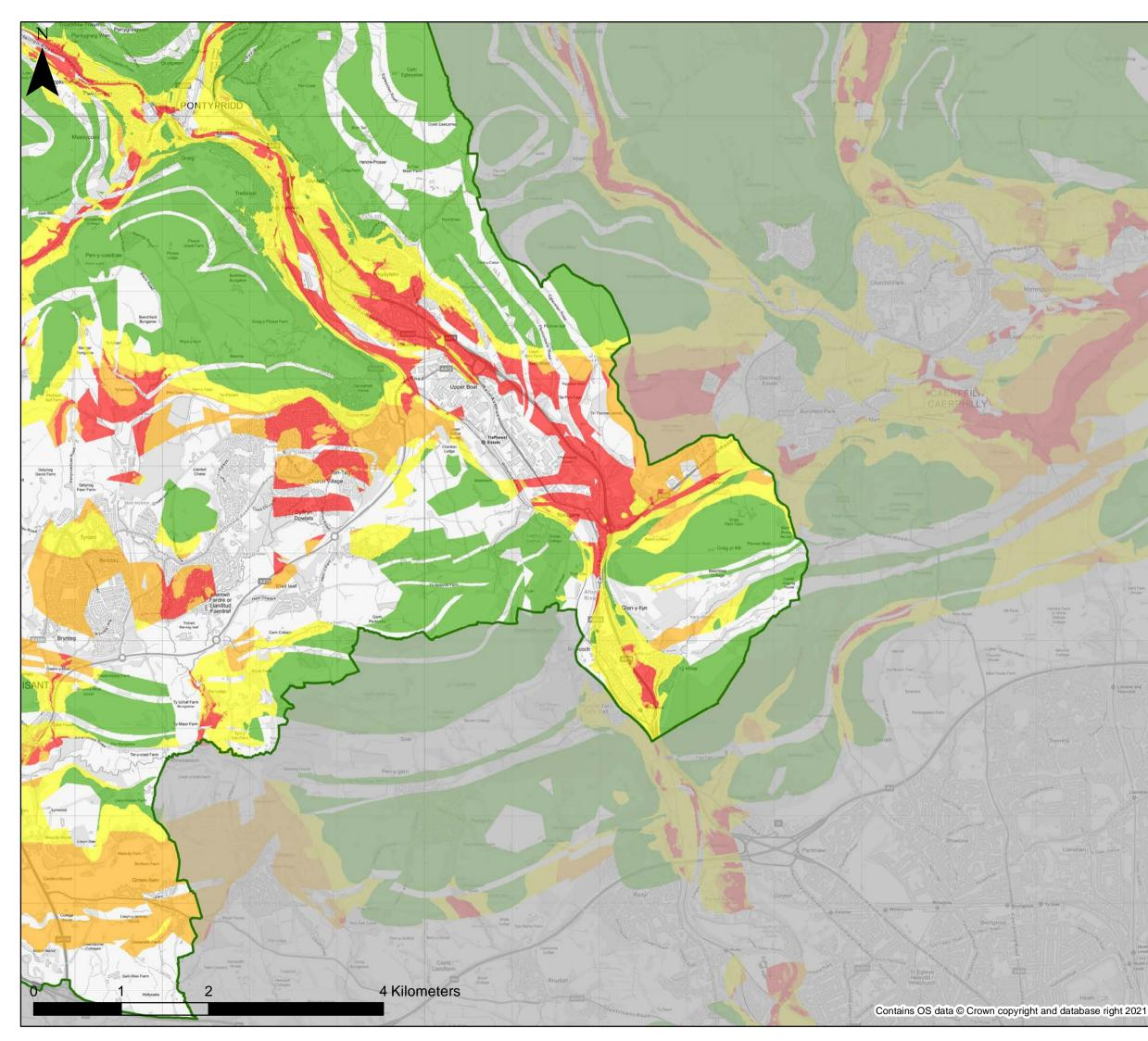
Page number 3 of 5	Drawn	HB	19/01/2022
	Checked	PR	20/01/2022
	Approved	GB	24/01/2022

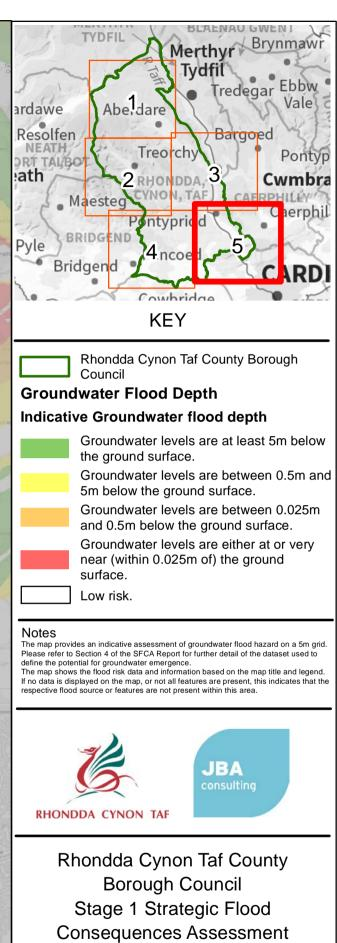




Approved GB

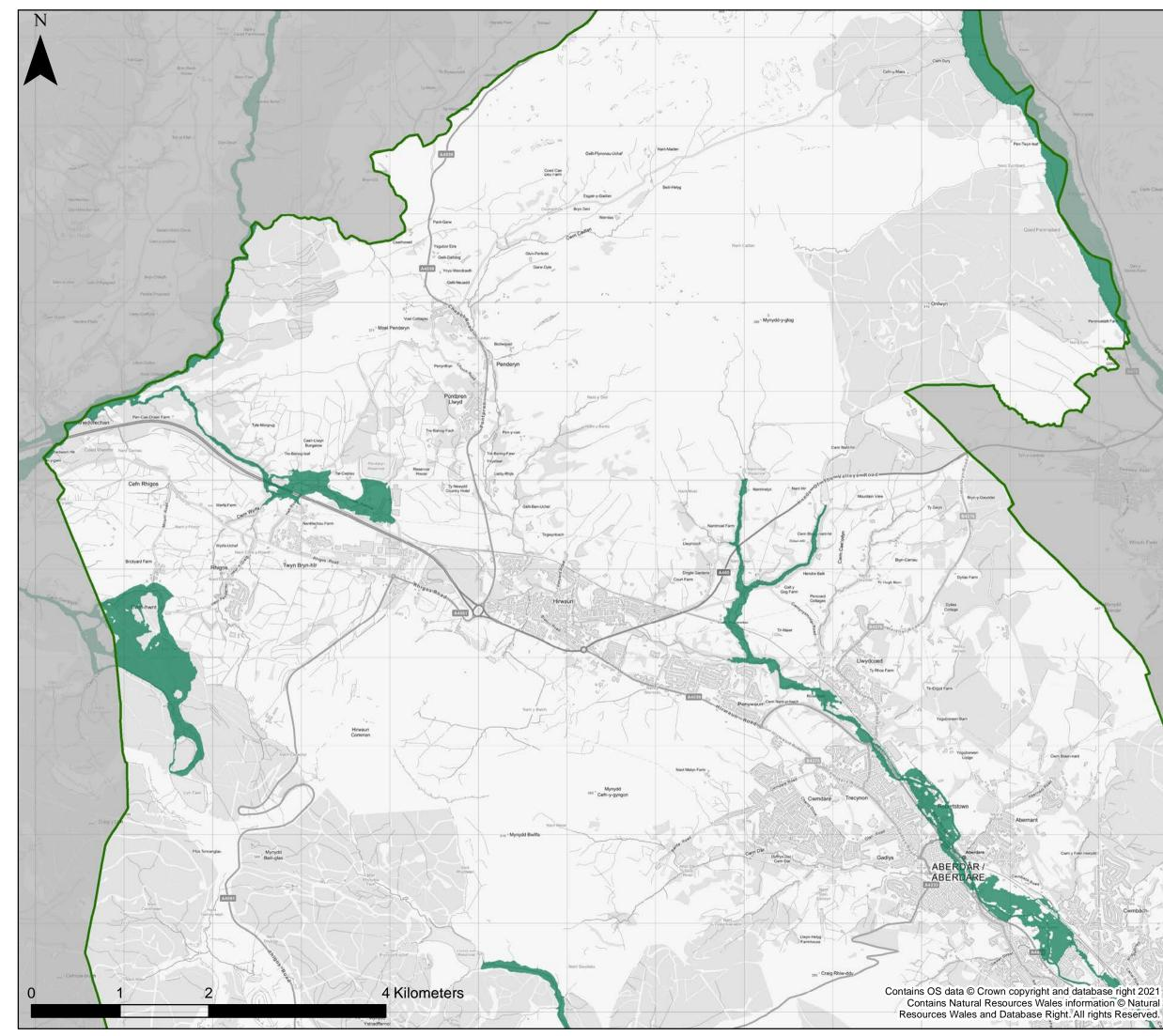
24/01/2022

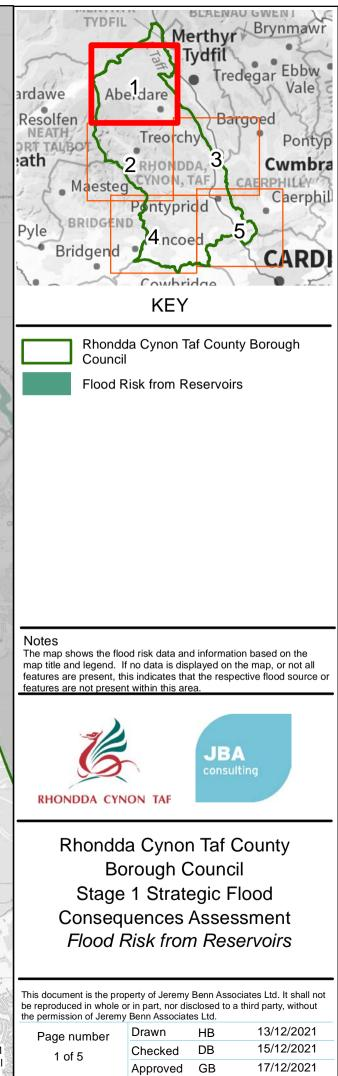


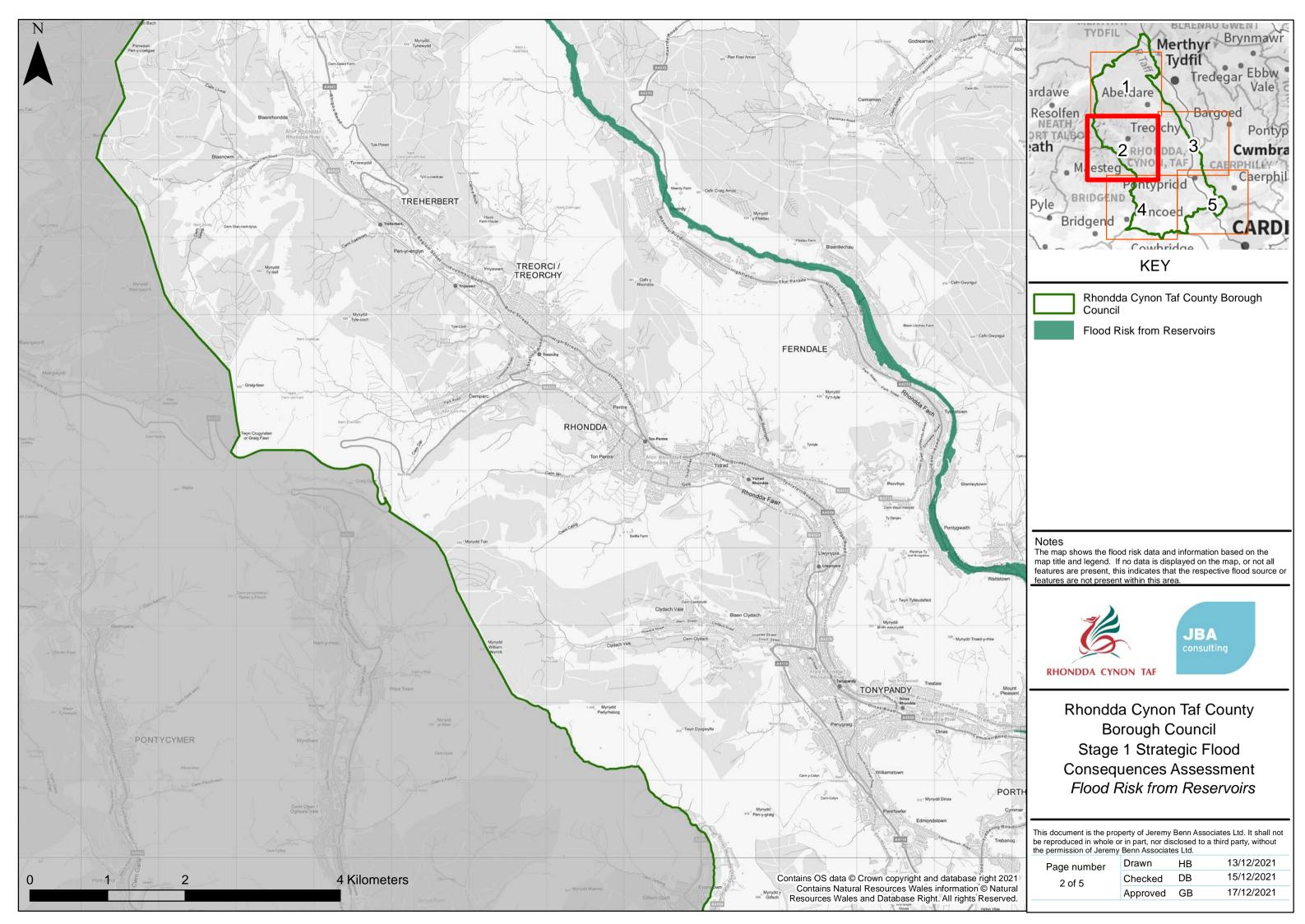


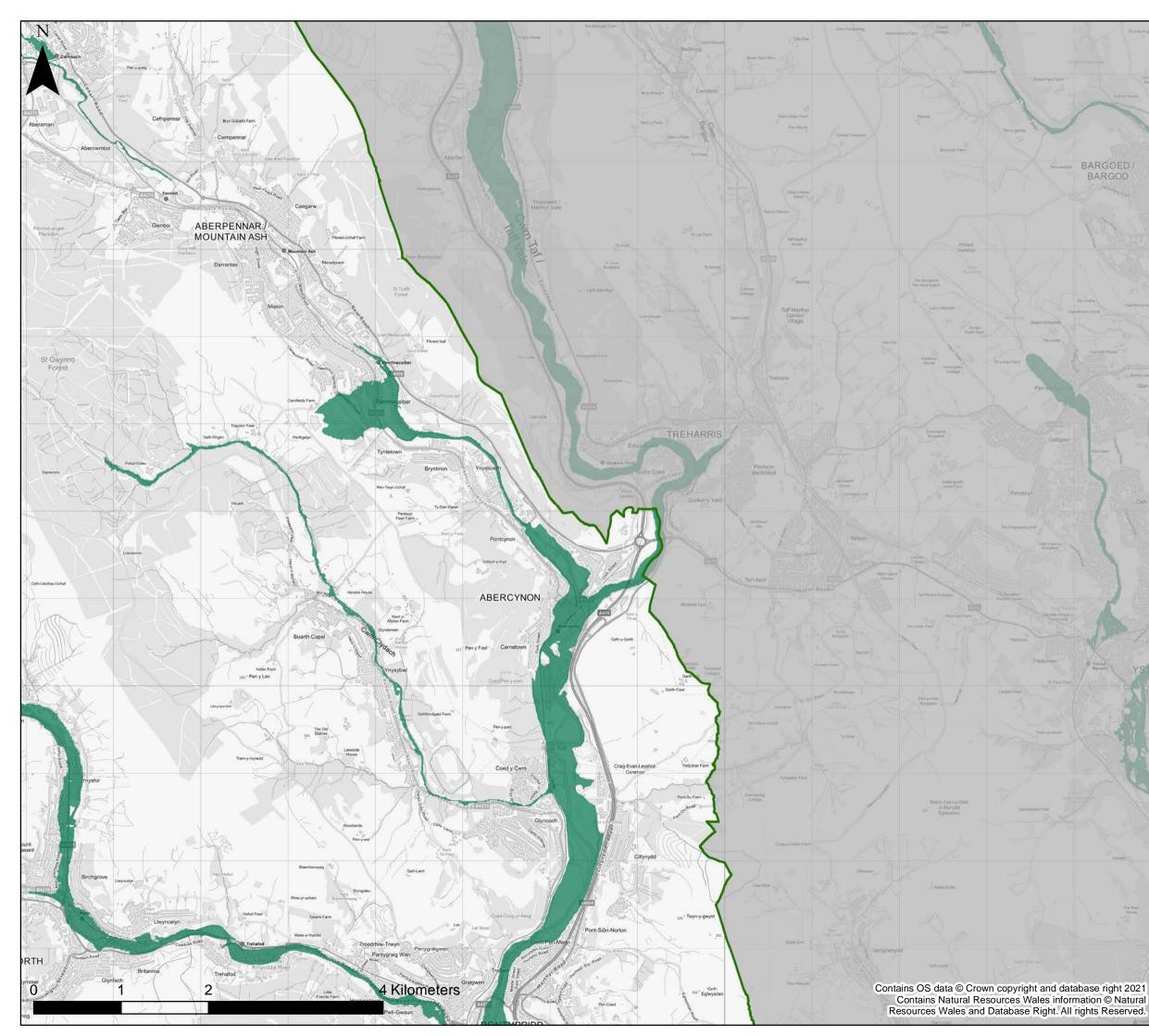
Flood Risk from Groundwater

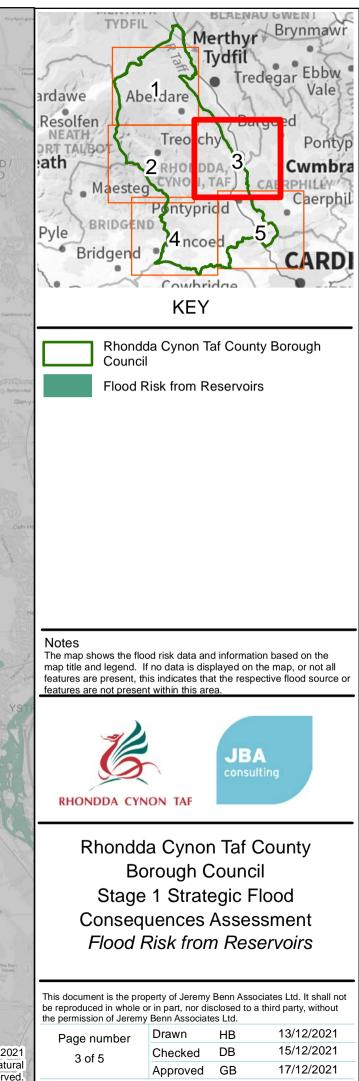
Page number 5 of 5	Drawn	HB	19/01/2022
	Checked	PR	20/01/2022
	Approved	GB	24/01/2022

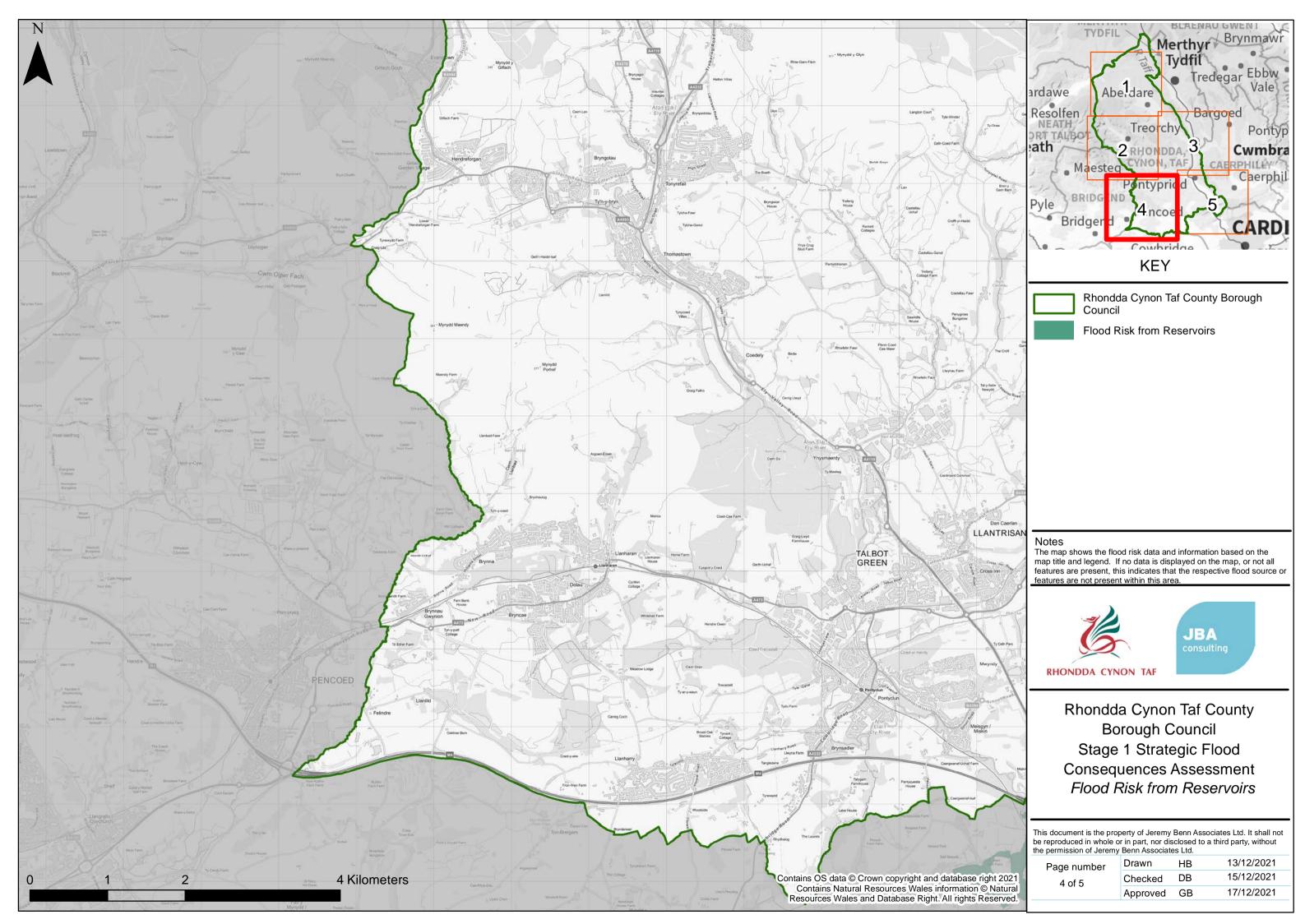


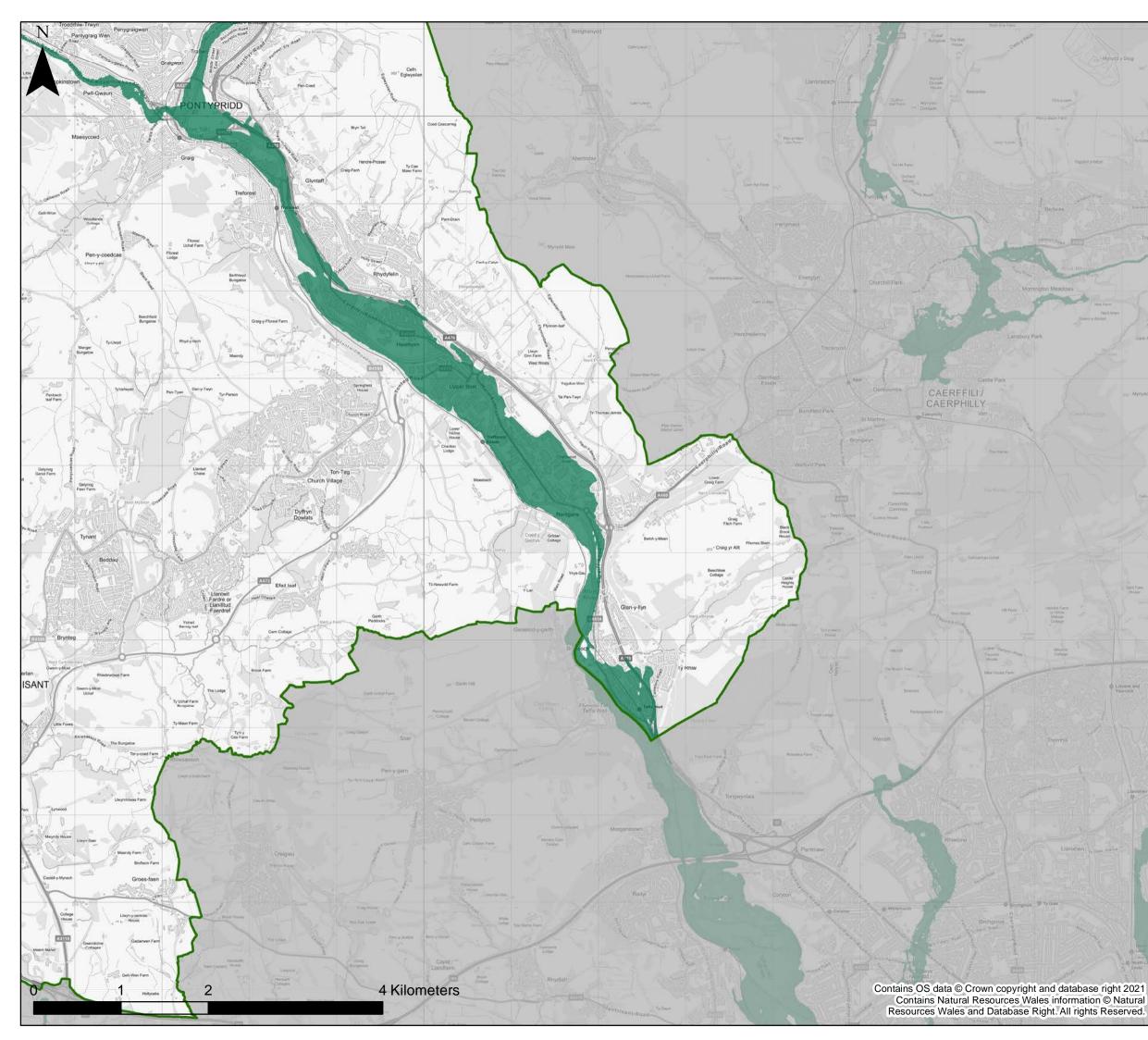


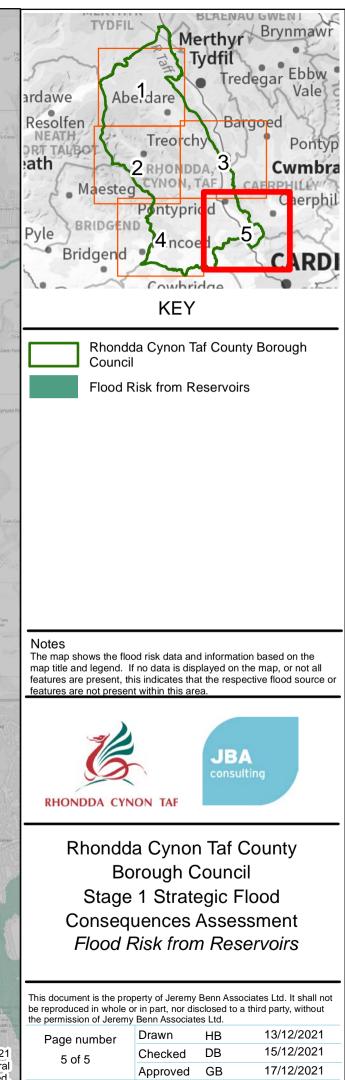


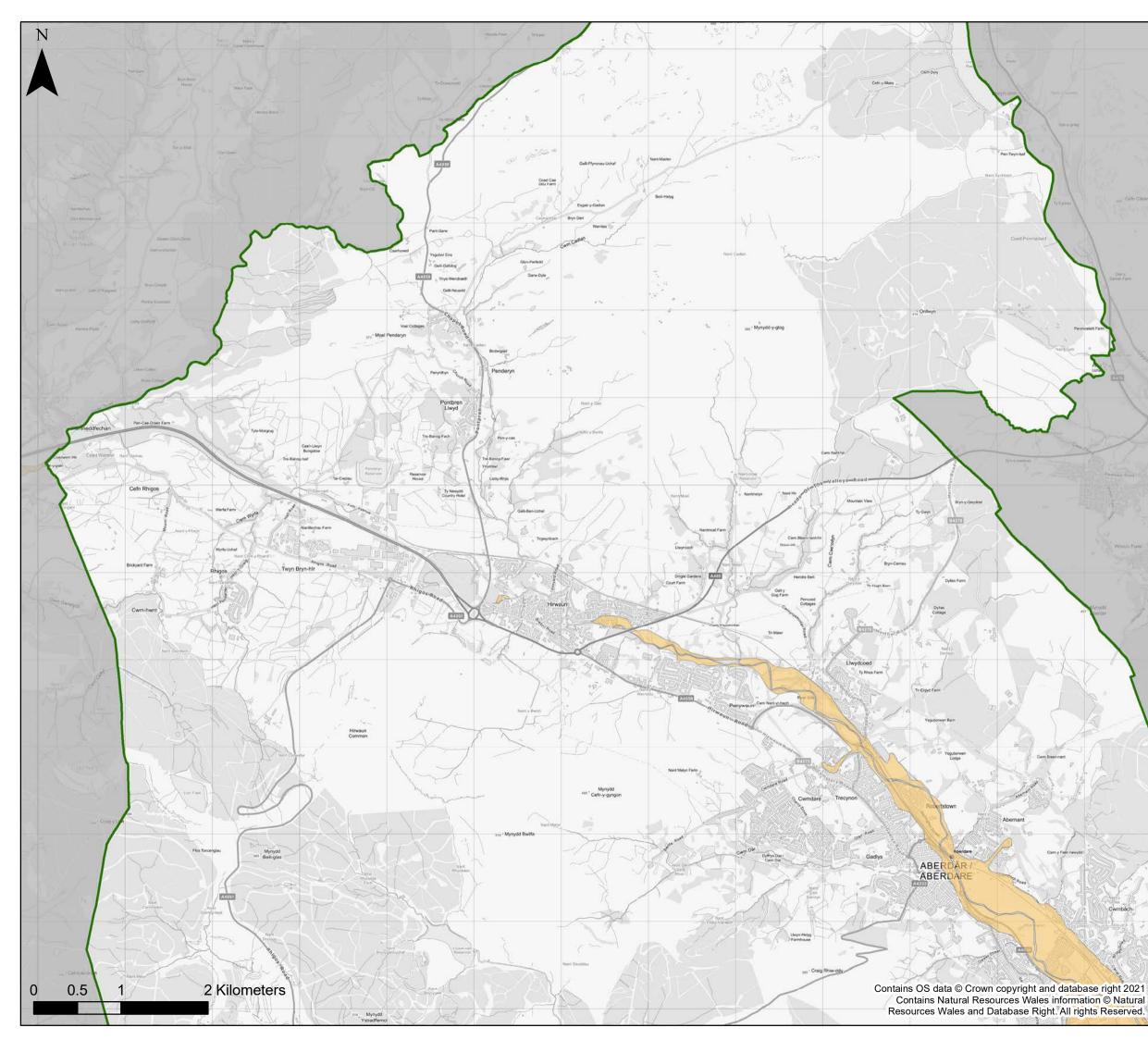


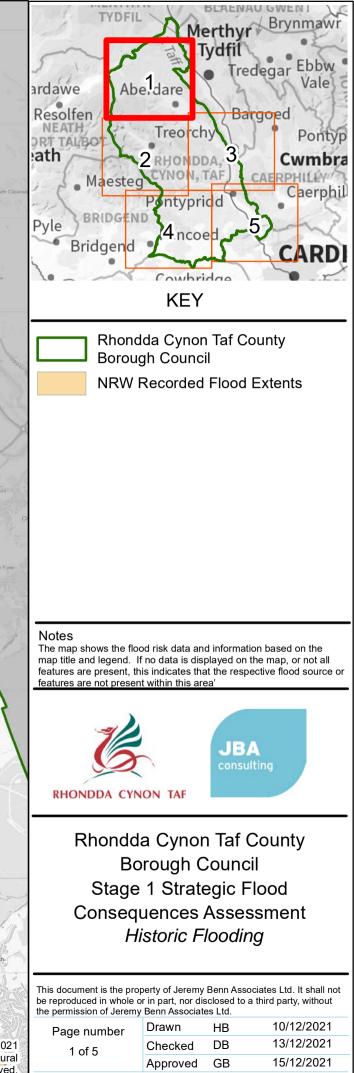


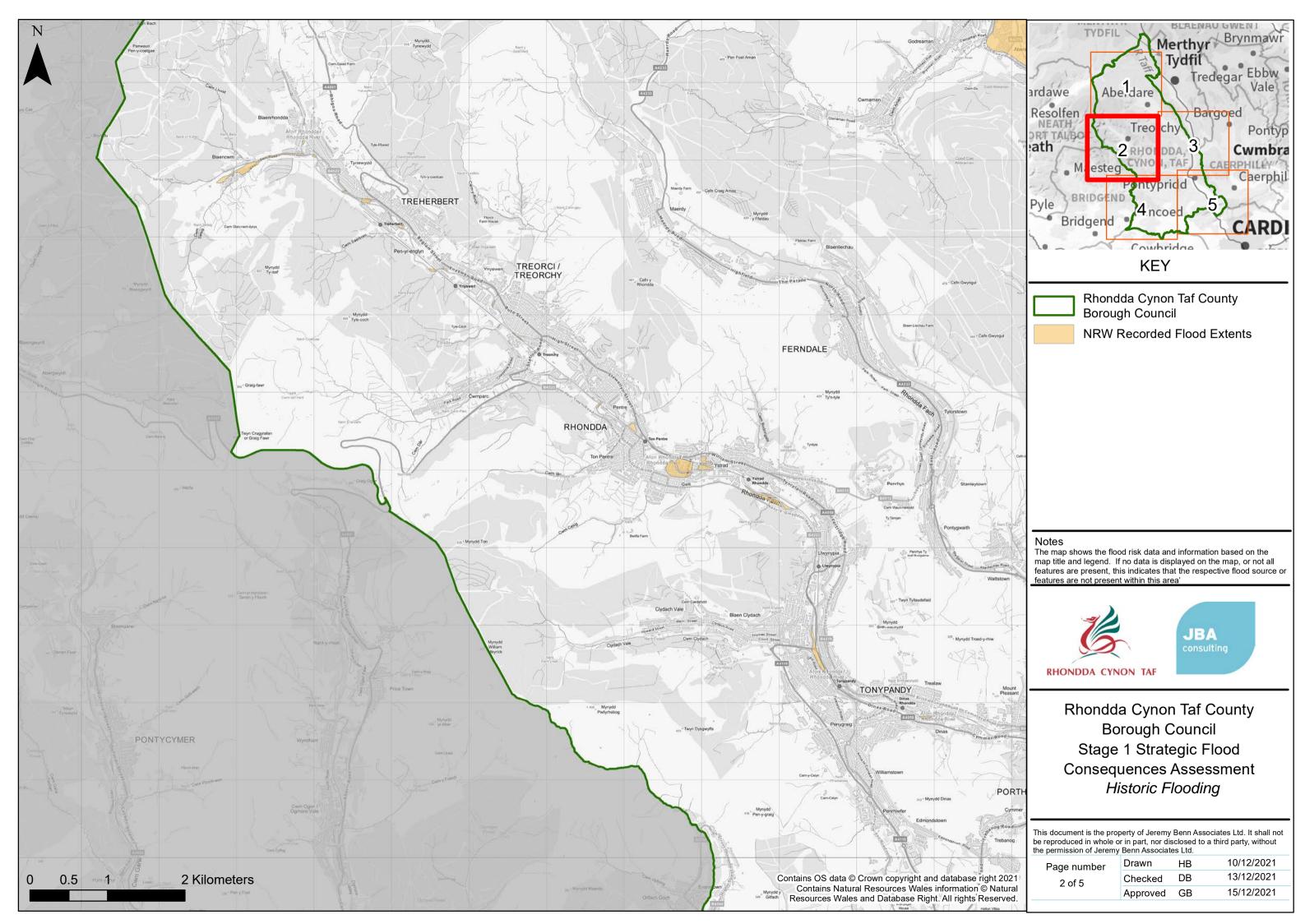


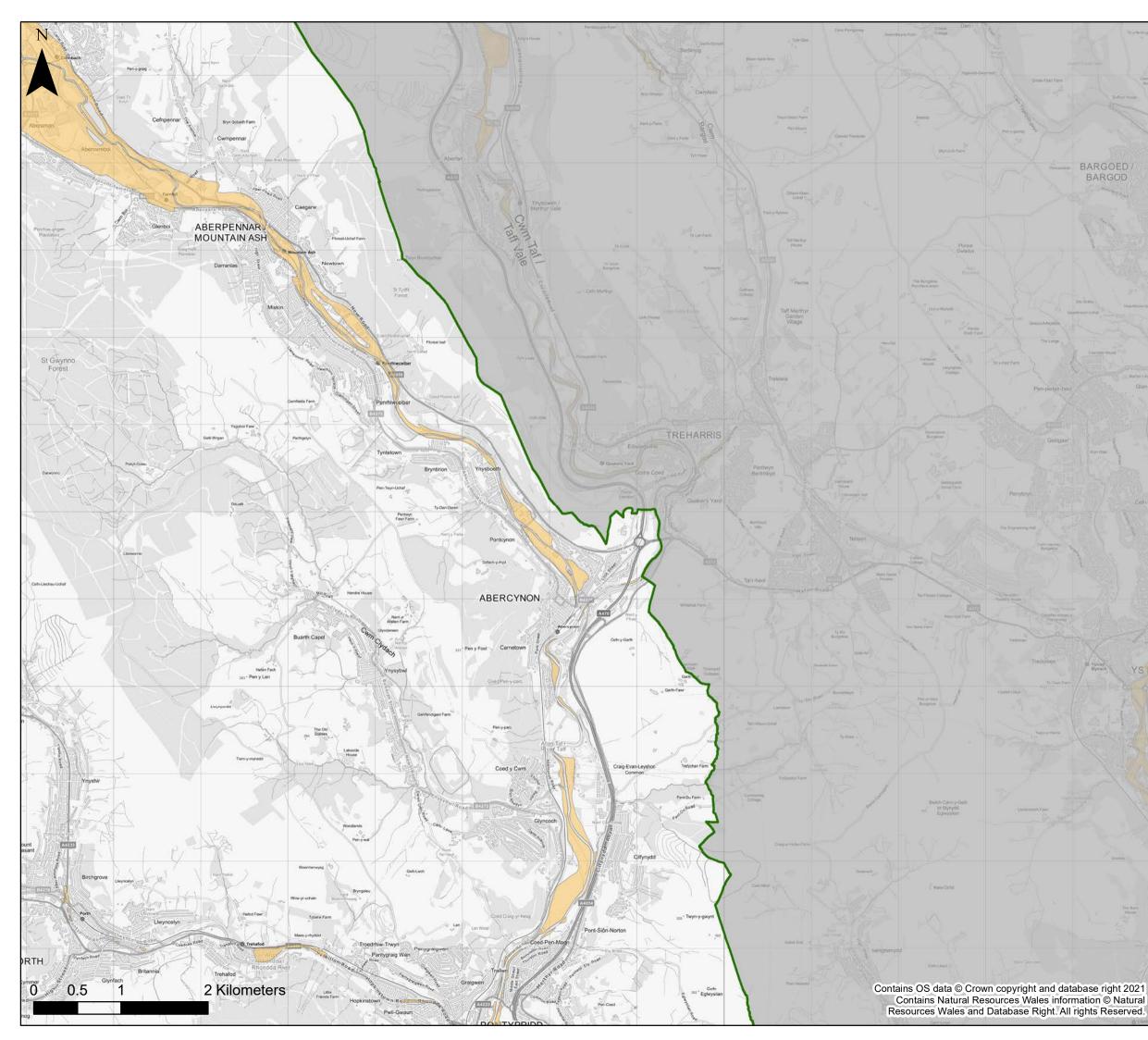


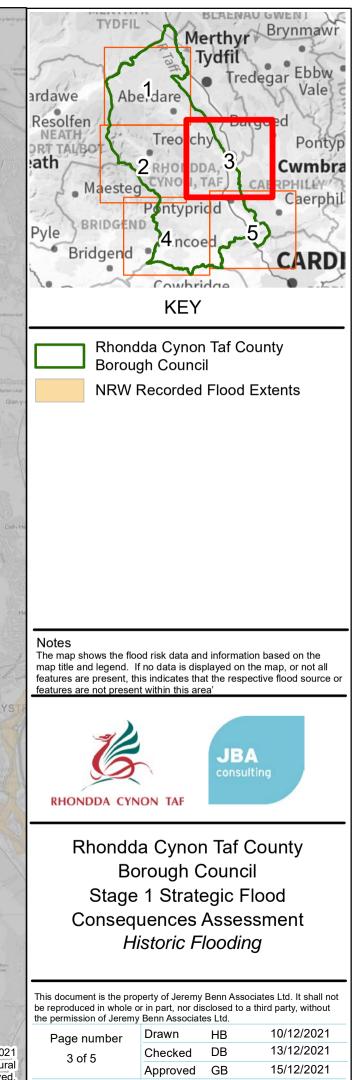


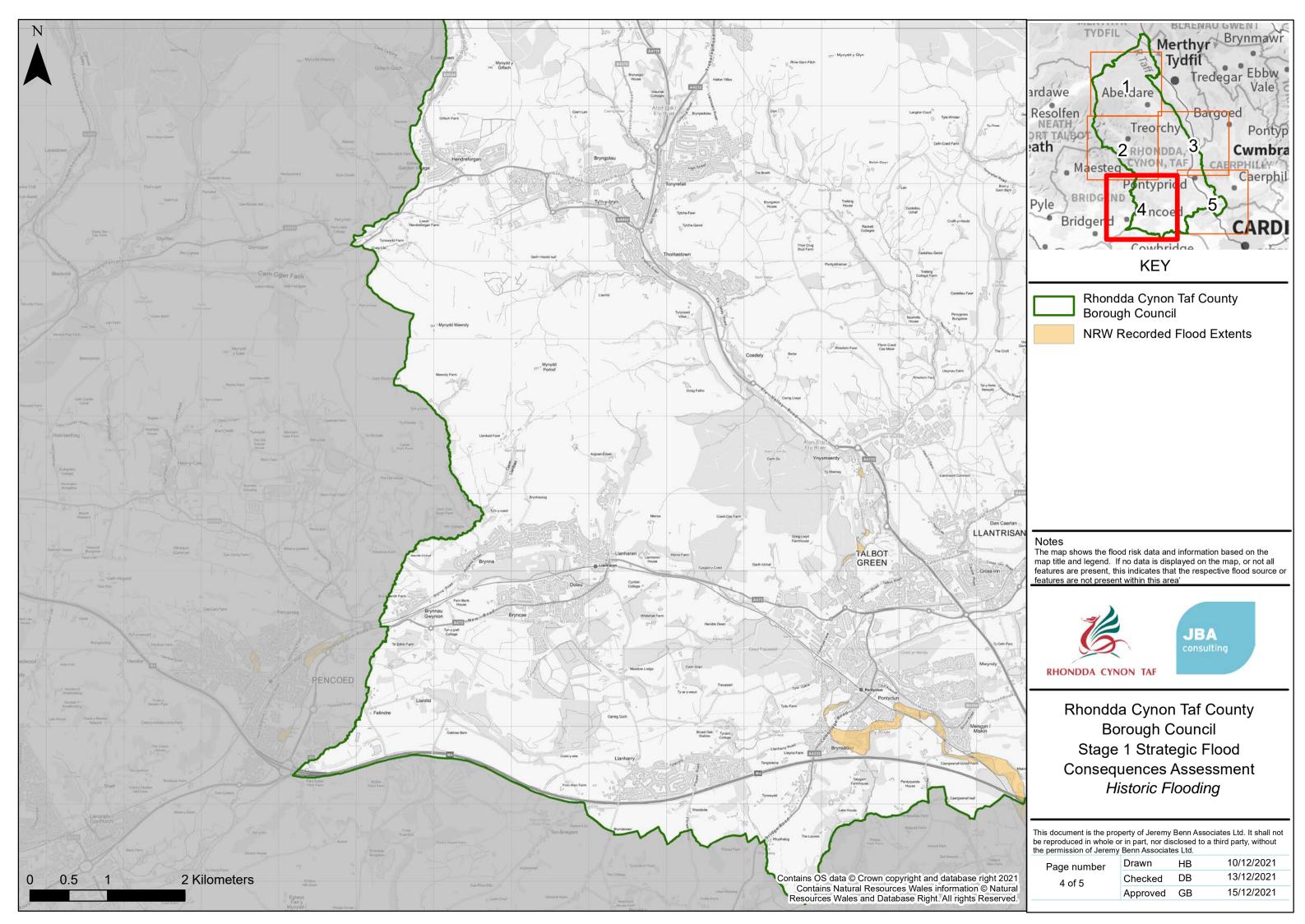


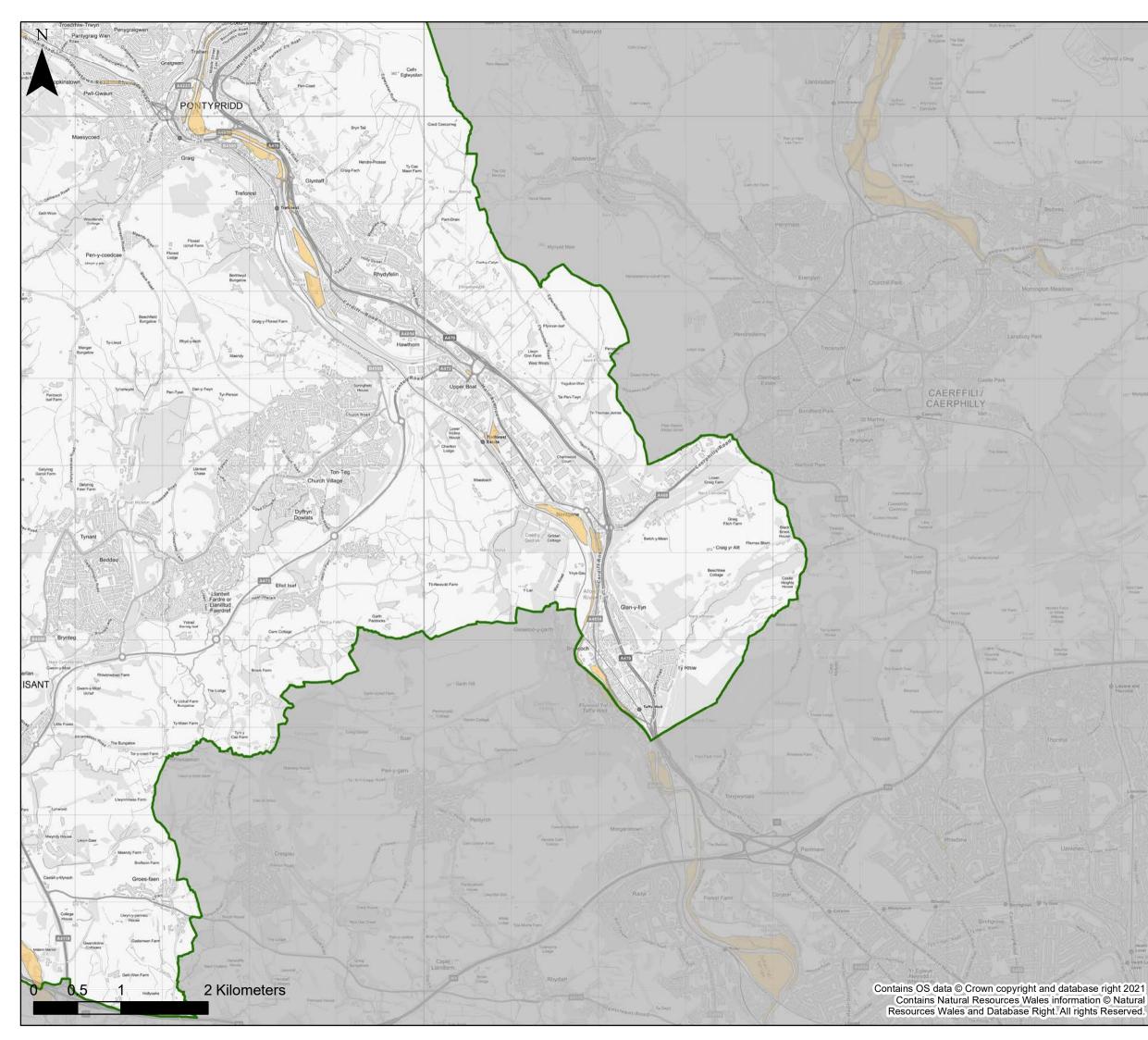


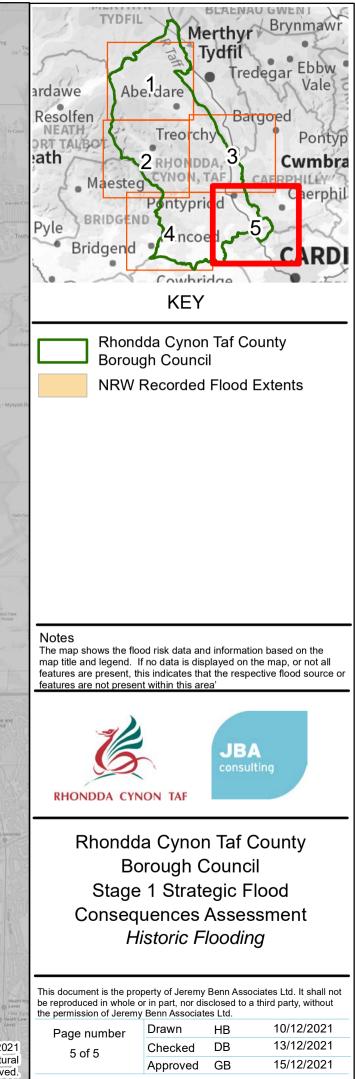


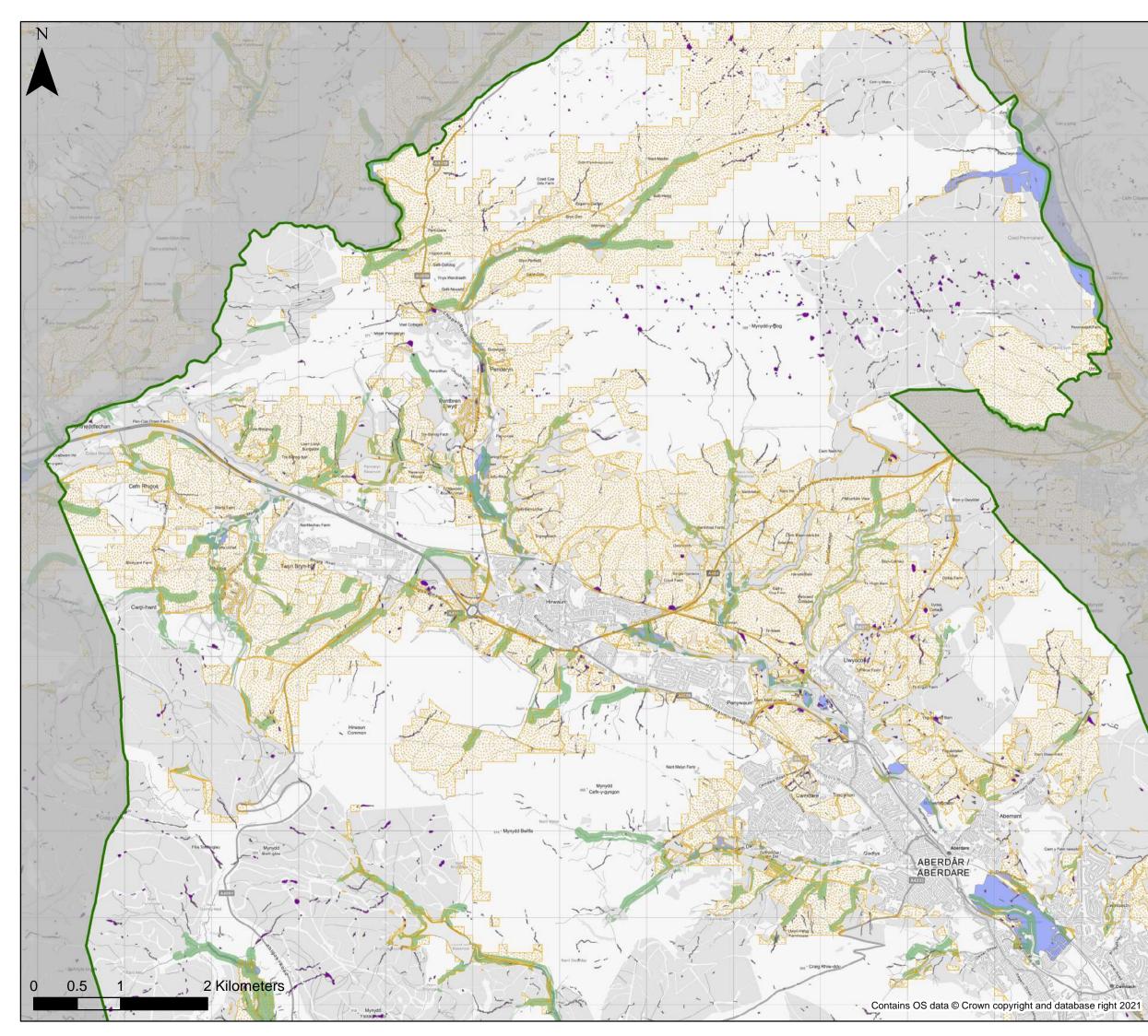


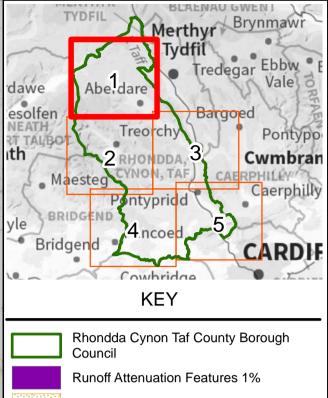












Wider Catchment Woodland Potential

Riparian Woodland Planting Potential

Floodplain Woodland Planting Potential

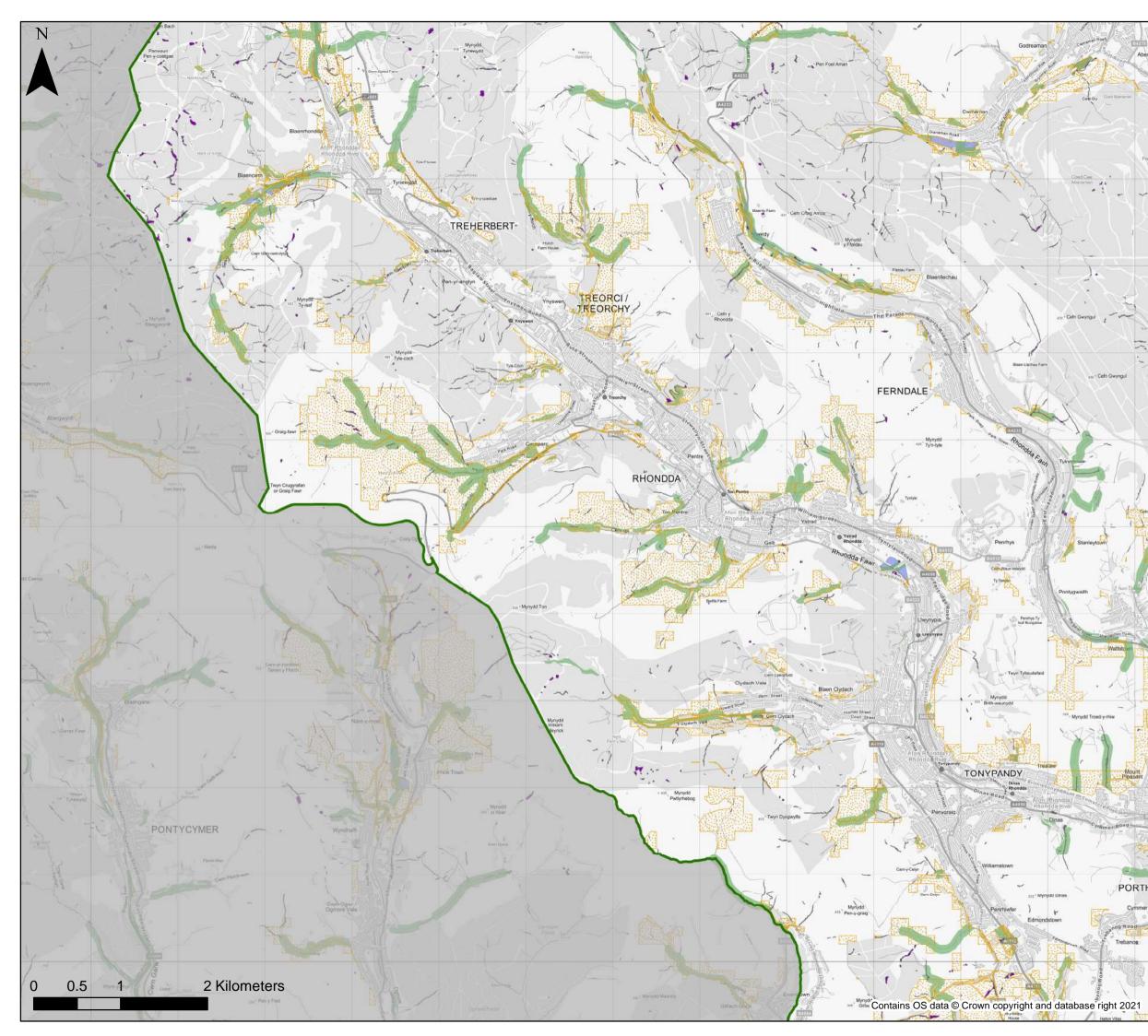
Notes

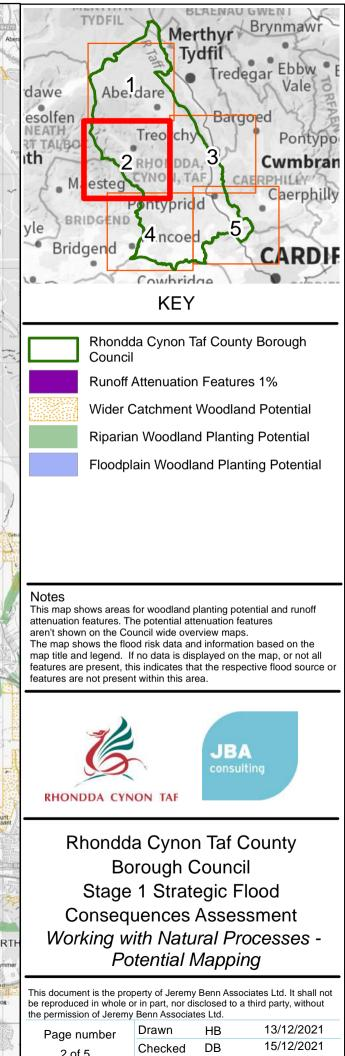
This map shows areas for woodland planting potential and runoff attenuation features. The potential attenuation features aren't shown on the Council wide overview maps. The map shows the flood risk data and information based on the map title and legend. If no data is displayed on the map, or not all features are present, this indicates that the respective flood source or features are not present within this area.



Rhondda Cynon Taf County Borough Council Stage 1 Strategic Flood Consequences Assessment Working with Natural Processes -Potential Mapping

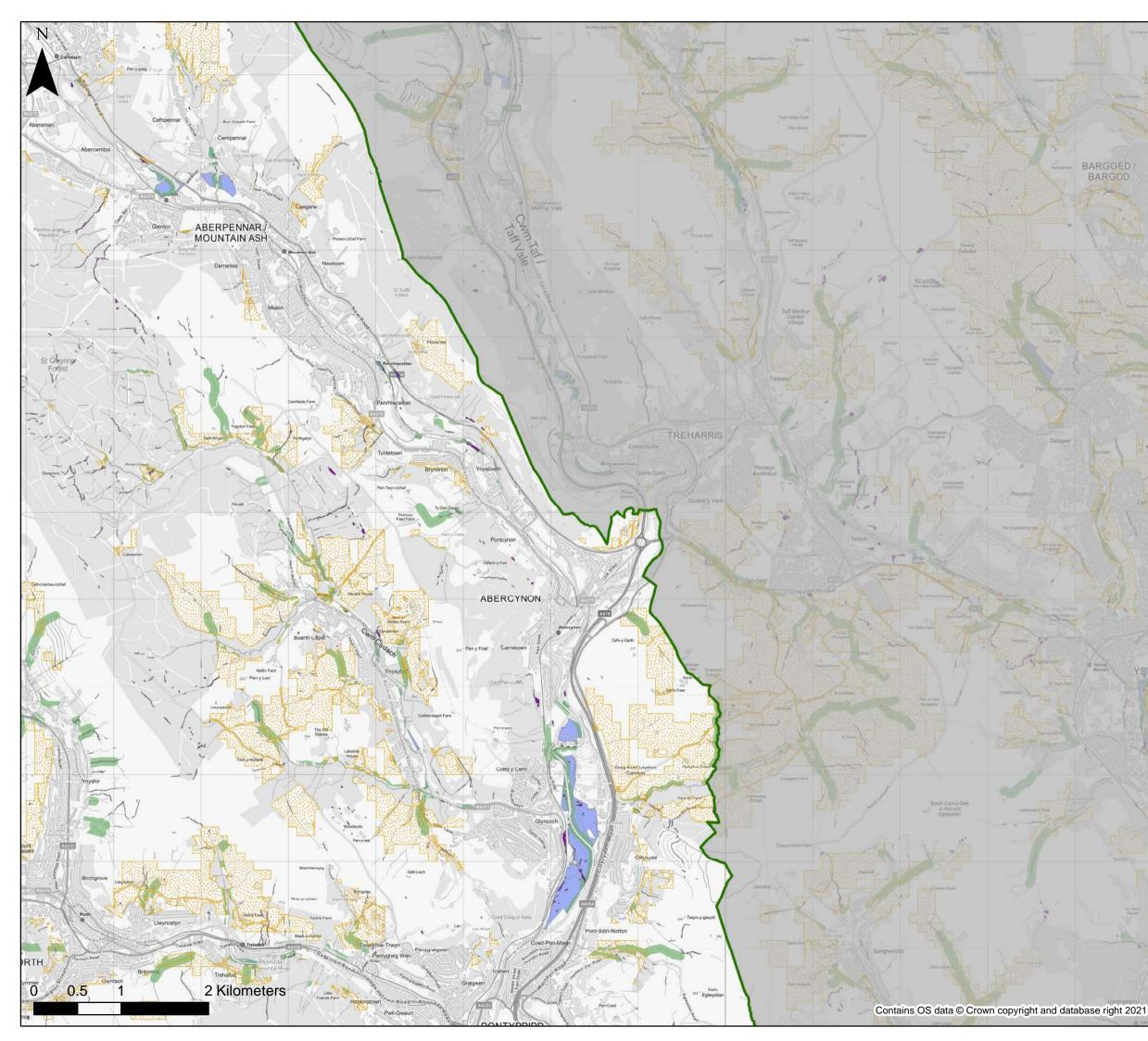
Page number 1 of 5	Drawn	HB	13/12/2021
	Checked	DB	15/12/2021
	Approved	GB	17/12/2021

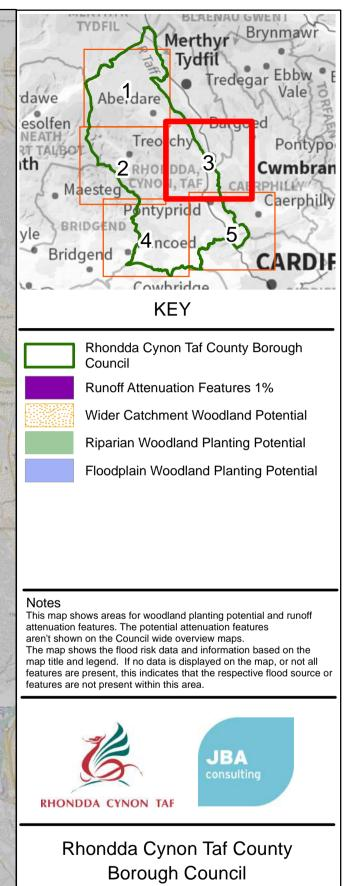




2 of 5

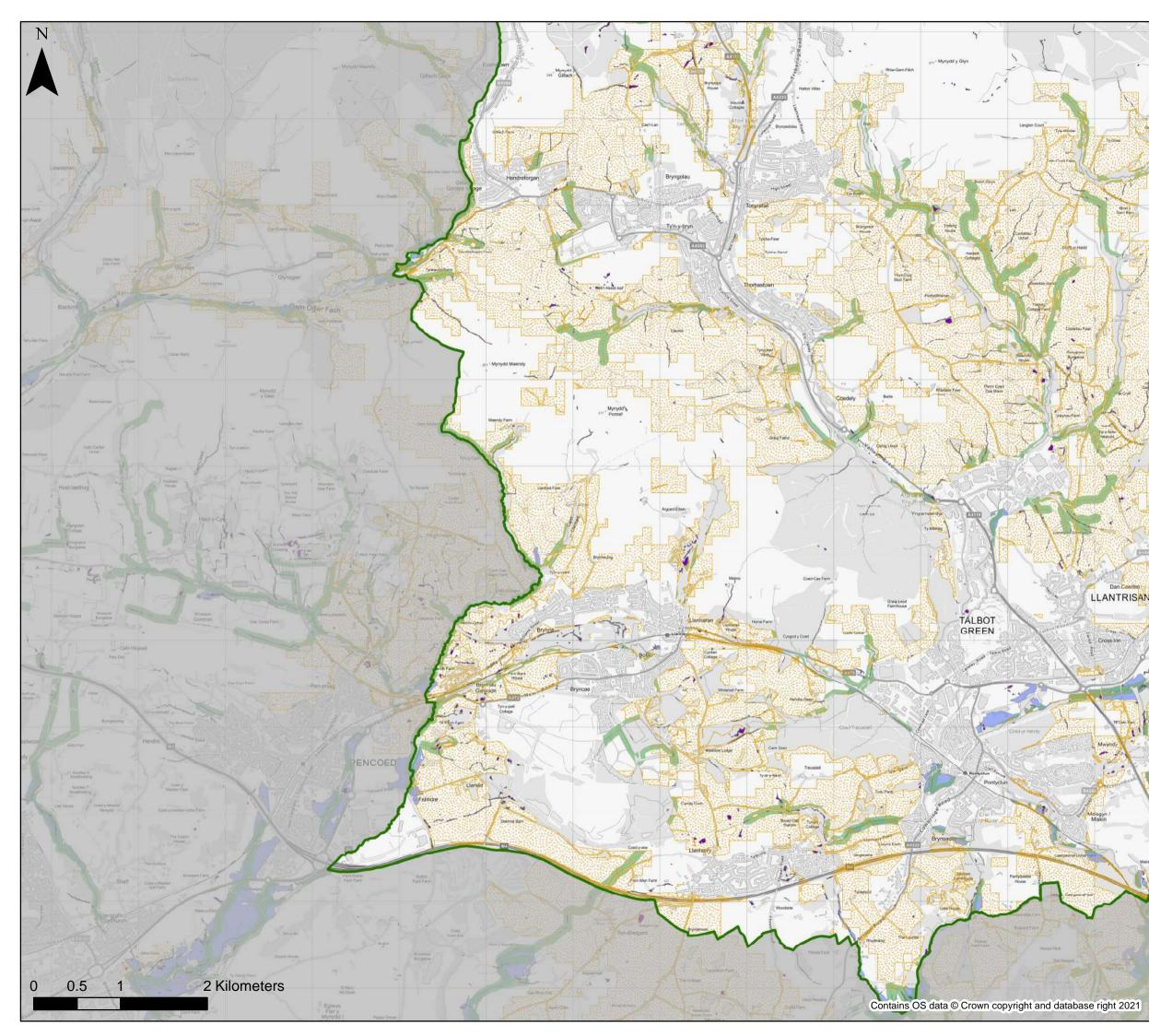
Approved GB 17/12/2021

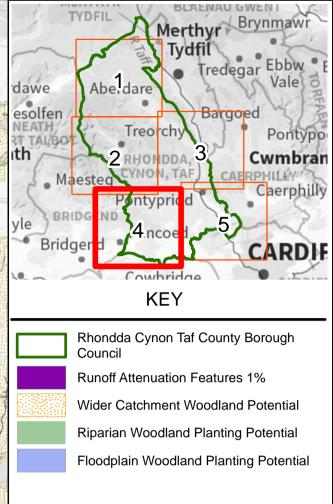




Stage 1 Strategic Flood Consequences Assessment Working with Natural Processes -Potential Mapping


Page number	Drawn	HB	13/12/2021
3 of 5	Checked	DB	15/12/2021
	Approved	GB	17/12/2021



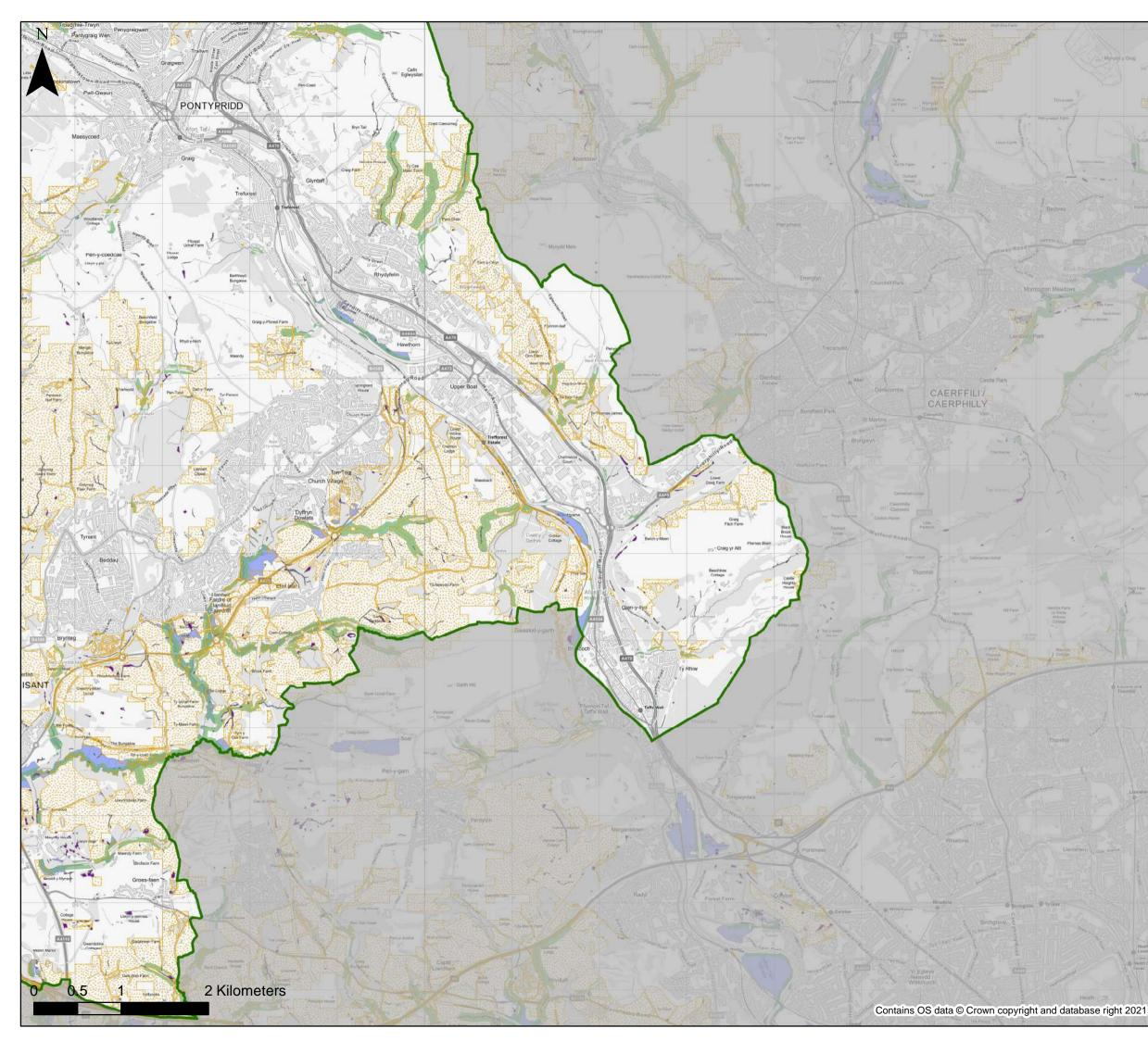


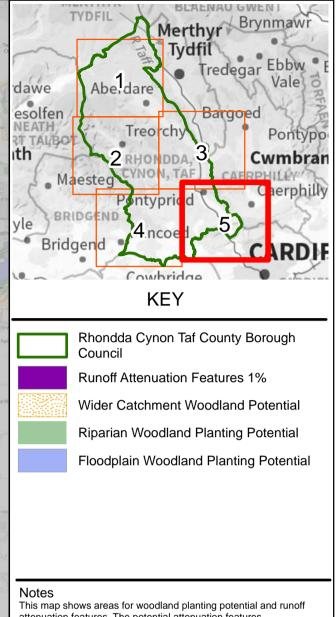
Notes

This map shows areas for woodland planting potential and runoff attenuation features. The potential attenuation features aren't shown on the Council wide overview maps. The map shows the flood risk data and information based on the map title and legend. If no data is displayed on the map, or not all features are present, this indicates that the respective flood source or features are not present within this area.



Drawn	HB	13/12/2021
Checked	DB	15/12/2021
Approved	GB	17/12/2021
	Checked	Checked DB





attenuation features. The potential attenuation features aren't shown on the Council wide overview maps. The map shows the flood risk data and information based on the map title and legend. If no data is displayed on the map, or not all features are present, this indicates that the respective flood source or features are not present within this area.



Page number 5 of 5	Drawn	HB	13/12/2021
	Checked	DB	15/12/2021
	Approved	GB	17/12/2021